

# TROPOSPHERIC WINDS OVER SUMATRA

---

Wojciech Szkółka, *Institute of Geophysics, Polish Academy of Sciences*

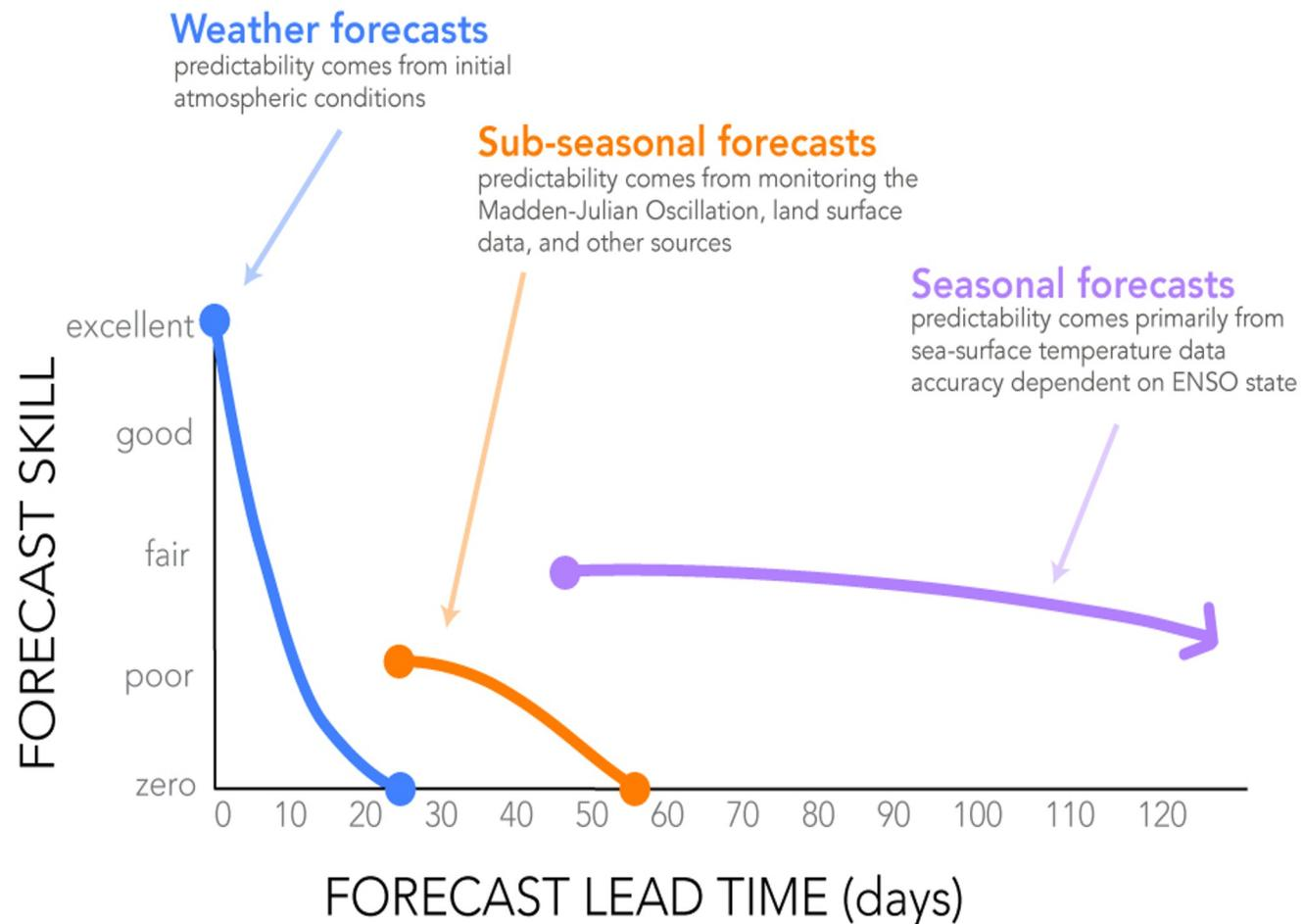
Supervisors:

dr Dariusz Baranowski, prof. Krzysztof Mizerski

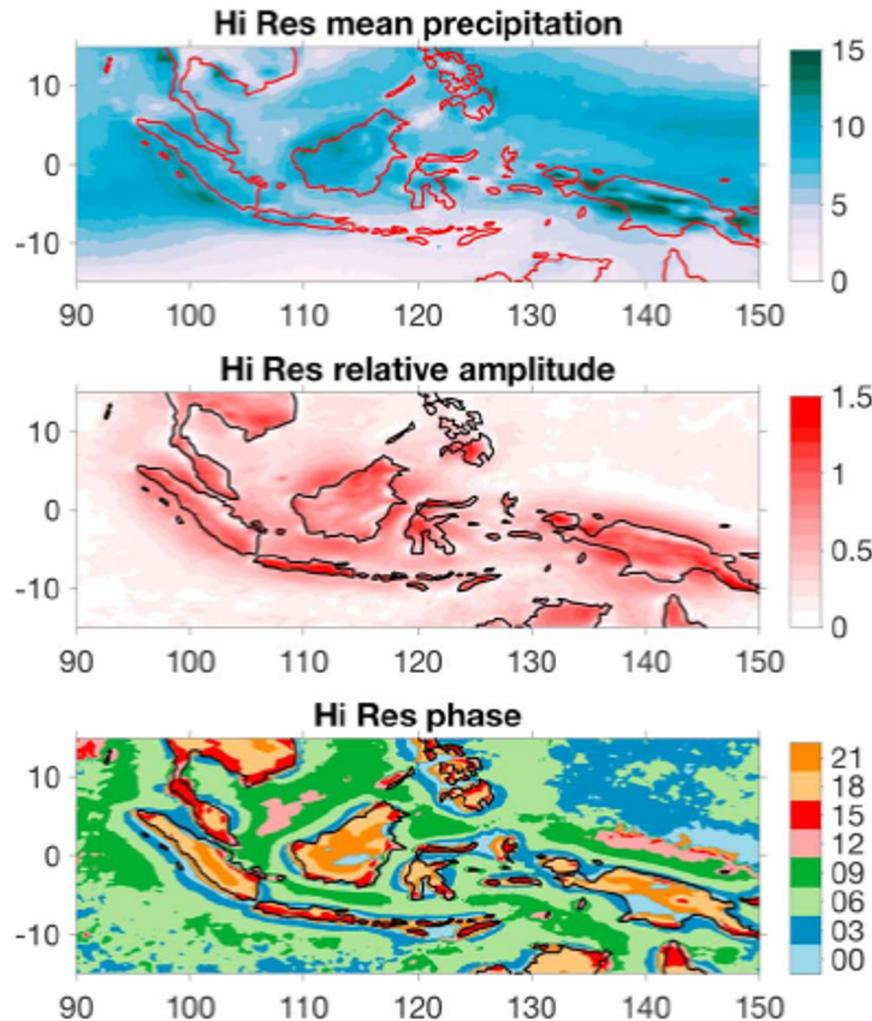
# Motivation

Phenomena occurring in the tropical atmosphere have a proven impact on weather around the globe (El Nino oscillation, Pineapple Express, teleconnections, etc.).

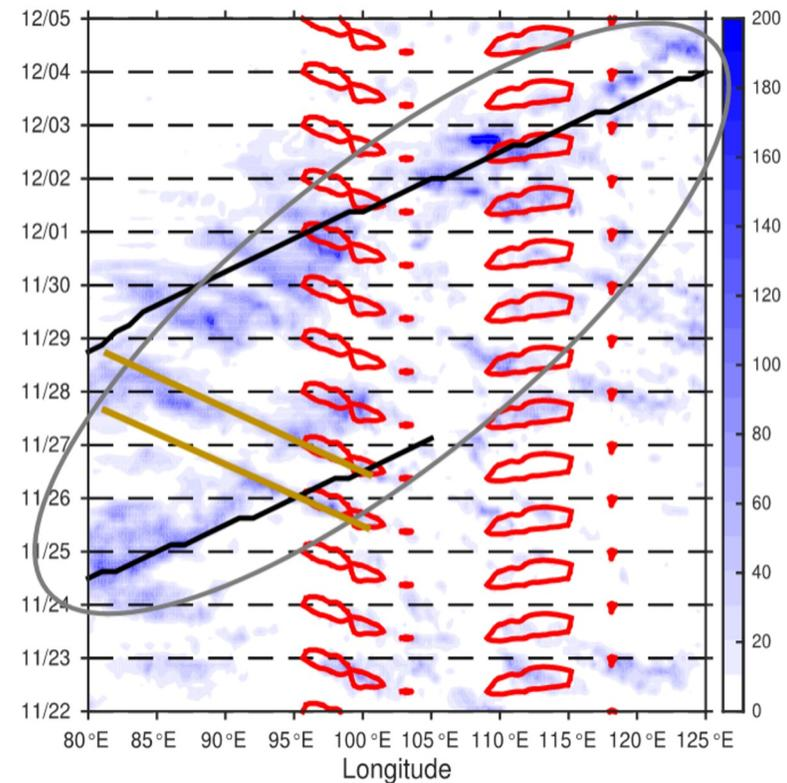
Better understanding of the tropical atmosphere behaviour leads to more accurate and faster prediction of the state of the atmosphere and extreme weather phenomena all over the Earth (also in Poland).



# Motivation



## TRMM precipitation



Baranowski et al (2016)

Madden-Julian  
Oscillation

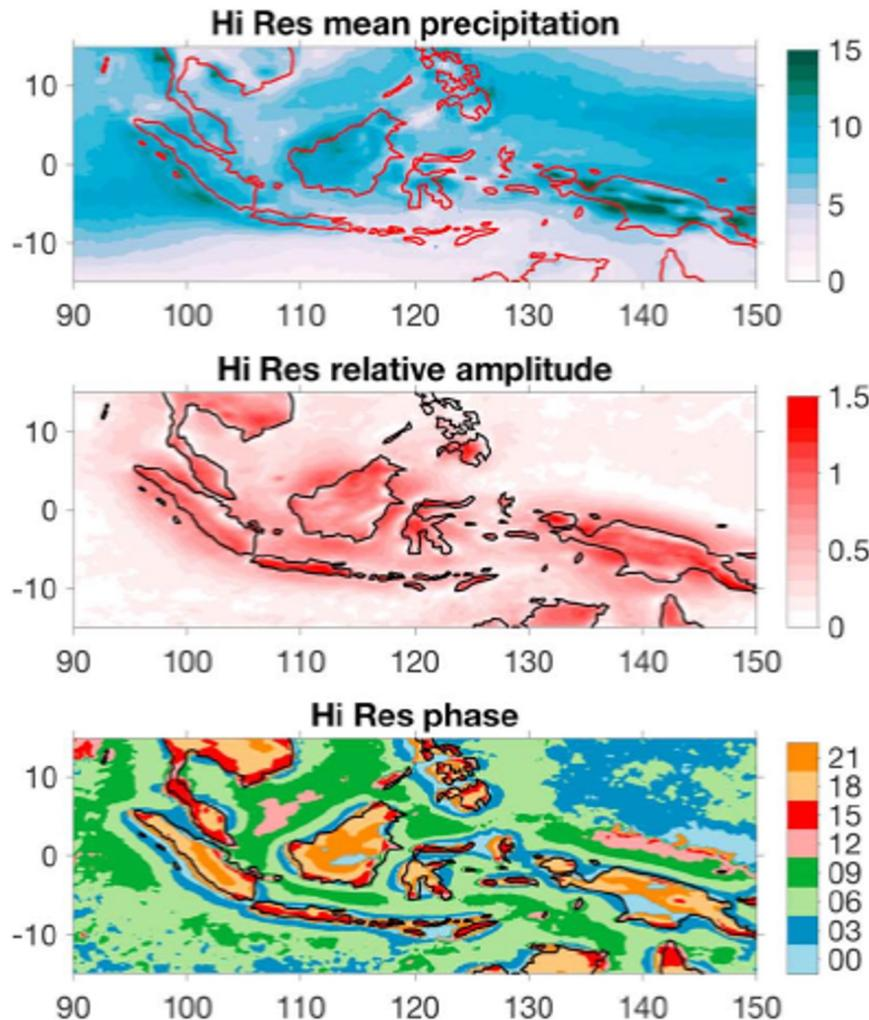
Convectively  
Coupled Kelvin  
waves

Mean  
Diurnal Cycle

Gravity  
waves

- weather over the Maritime Continent is dominated by the diurnal cycle
- large-scale phenomena like MJO and Kelvin waves are known to affect not only the amount of precipitation, but also modify the diurnal cycle

# Motivation



## Main goal:

- investigate the mean diurnal evolution of wind over Sumatra
- examine the impact of large-scale phenomena on mean flow and diurnal wind variability
- weather over the Maritime Continent is dominated by the diurnal cycle
- large-scale phenomena like MJO and Kelvin waves are known to affect not only the amount of precipitation, but also modify the diurnal cycle

# Datasets and methodology

- Equatorial Atmospheric Radar (EAR), 2001-2019
- ERA-5 reanalysis, 2001-2019
- rain gauge in Kototabang, 2002-2016
- GPM (IMERG), 2001-2019

## Methodology:

- Extended boreal winter, November-March
- Climatology and anomalies (seasonal cycle removed)
- Mean vertical profiles of wind components
- Mean diurnal evolution
- Mean values and diurnal variation for each day (standard deviation)
- Composites for El Nino Southern Oscillation (ENSO), Madden-Julian Oscillation (MJO) and other phenomena

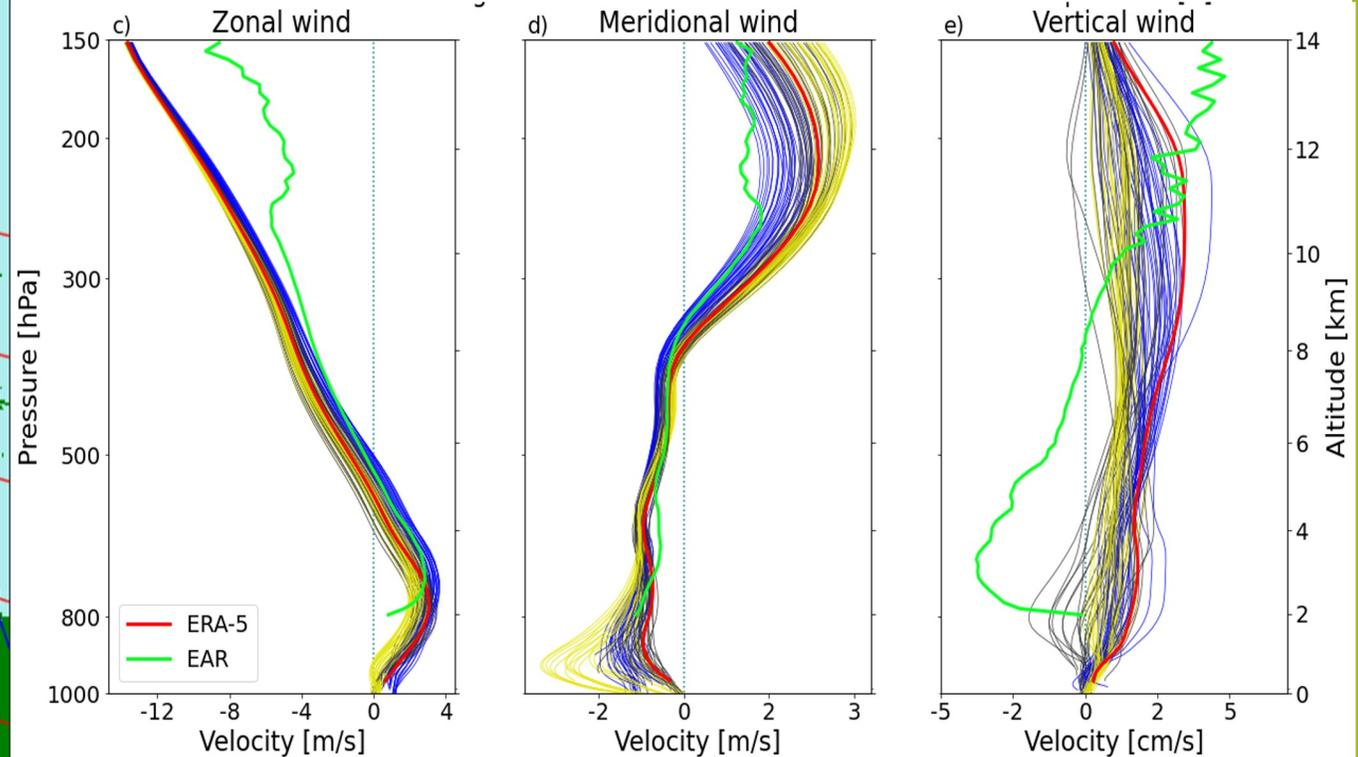
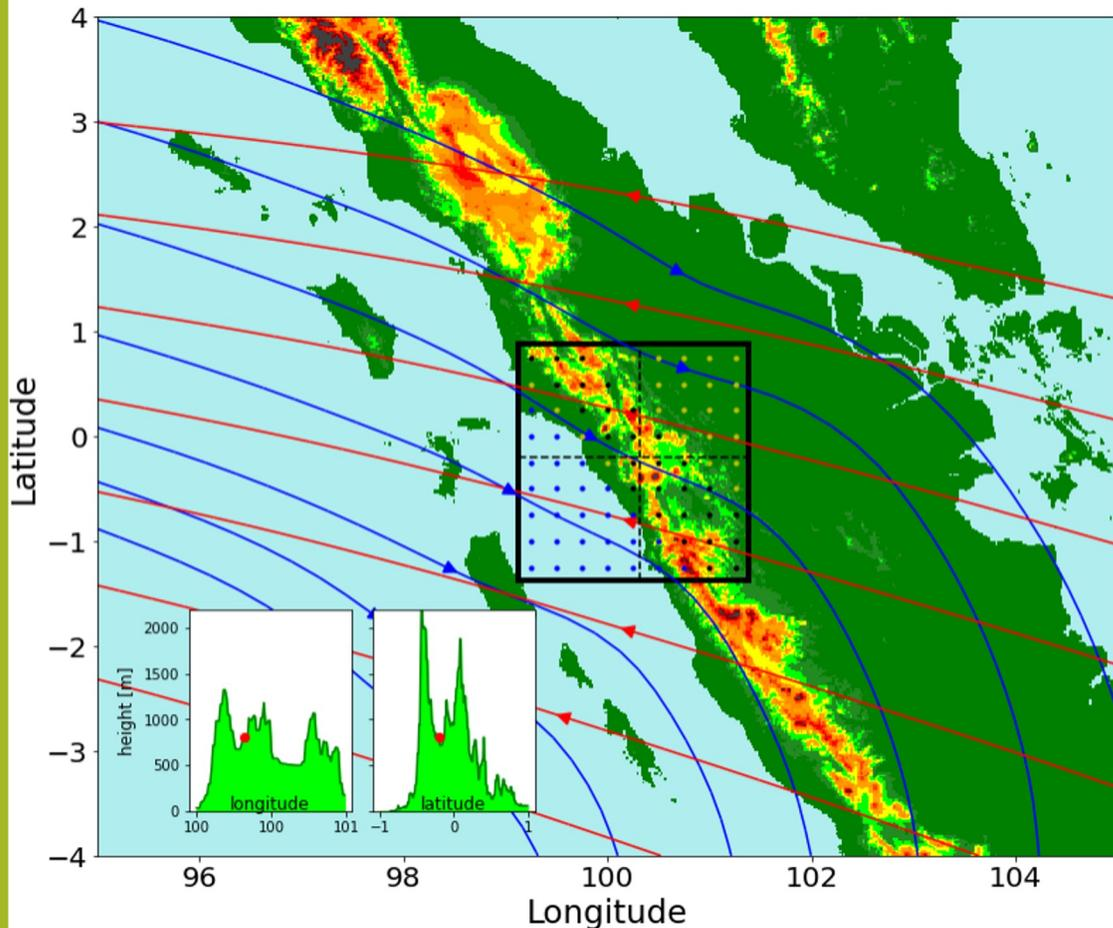
# Equatorial Atmospheric Radar

- Observation range: 1.5 km-20 km
- Time resolution: 10 minutes
- Vertical resolution: ~150m

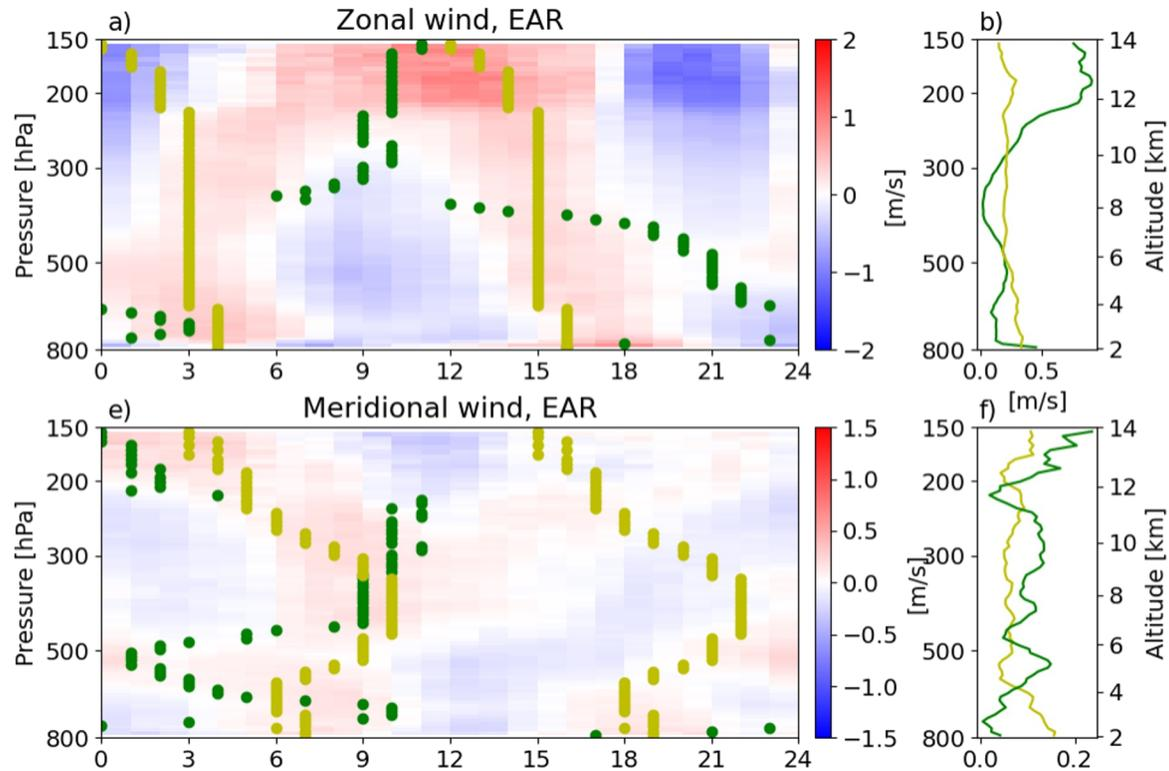


# Mean conditions

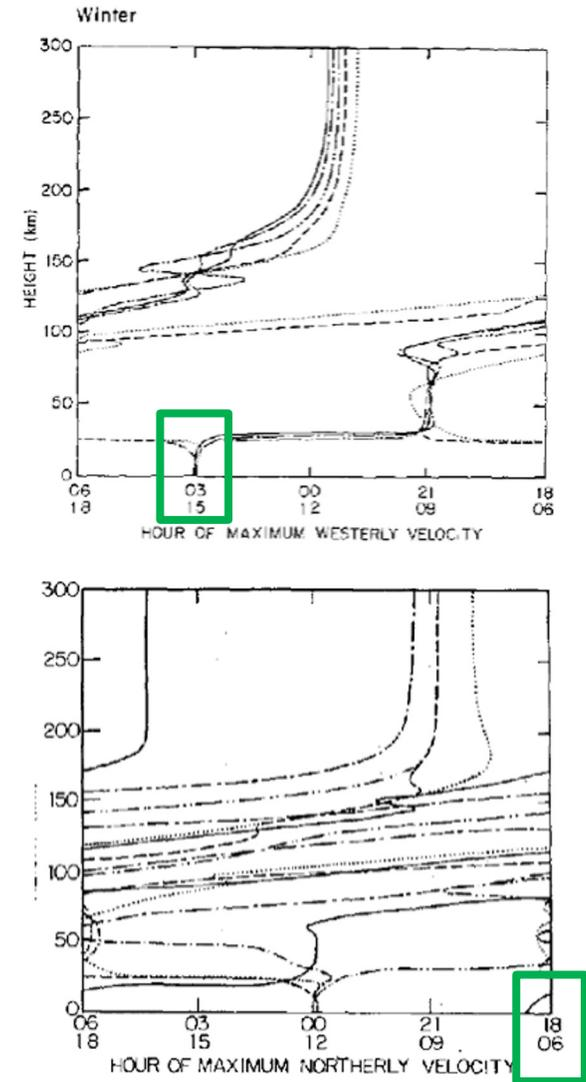
- Vertical shear of all wind components
- ERA-5 and EAR agree in horizontal wind data
- EAR observations of vertical wind differ with ERA-5 representation



# Mean diurnal evolution



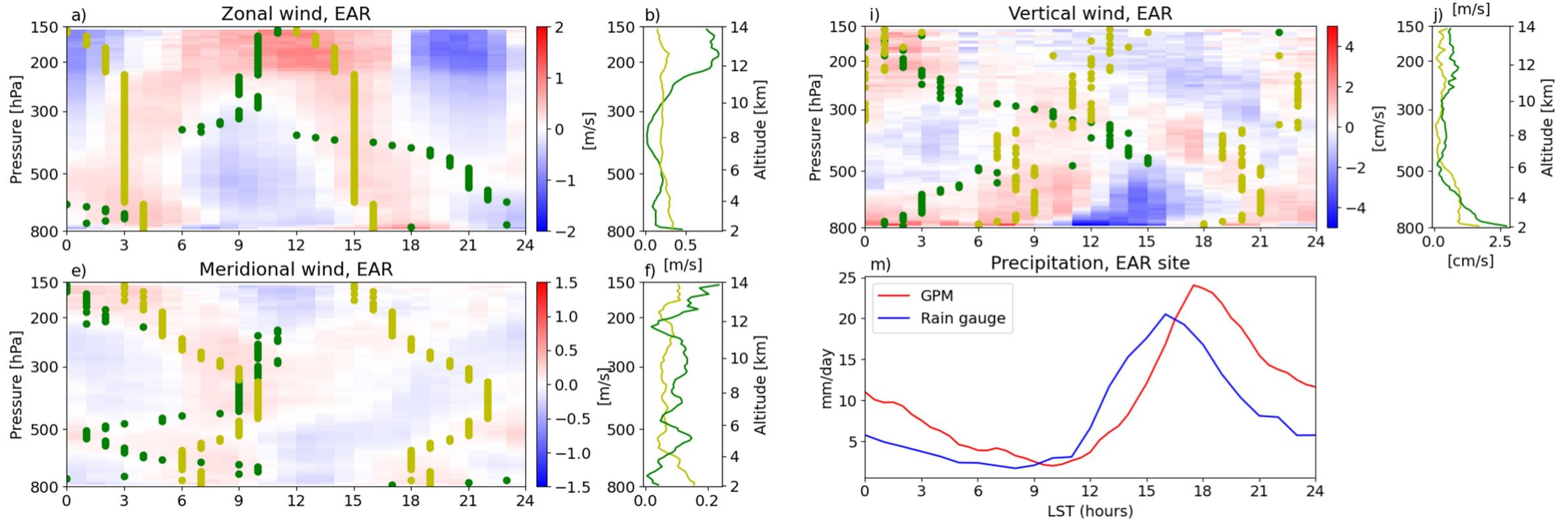
- Breeze circulation not visible (data above 2km, too high)
- Thermal tides visible in averaged horizontal wind diurnal variation



Lindzen, Hong 1974

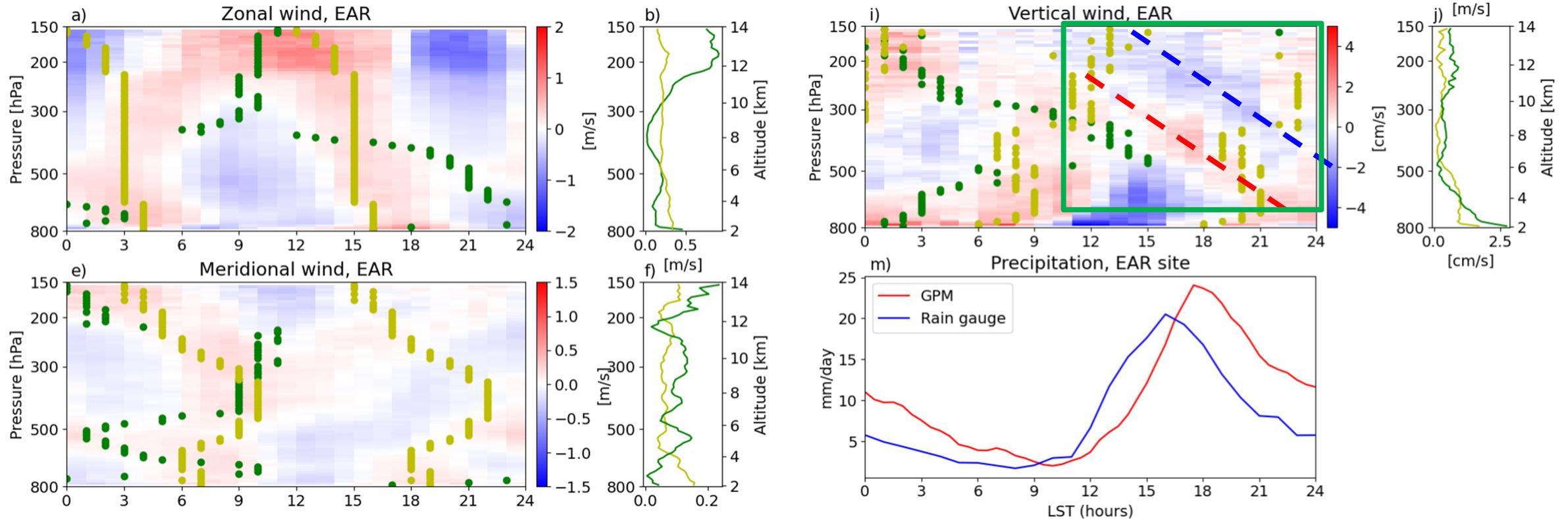


# Mean diurnal evolution



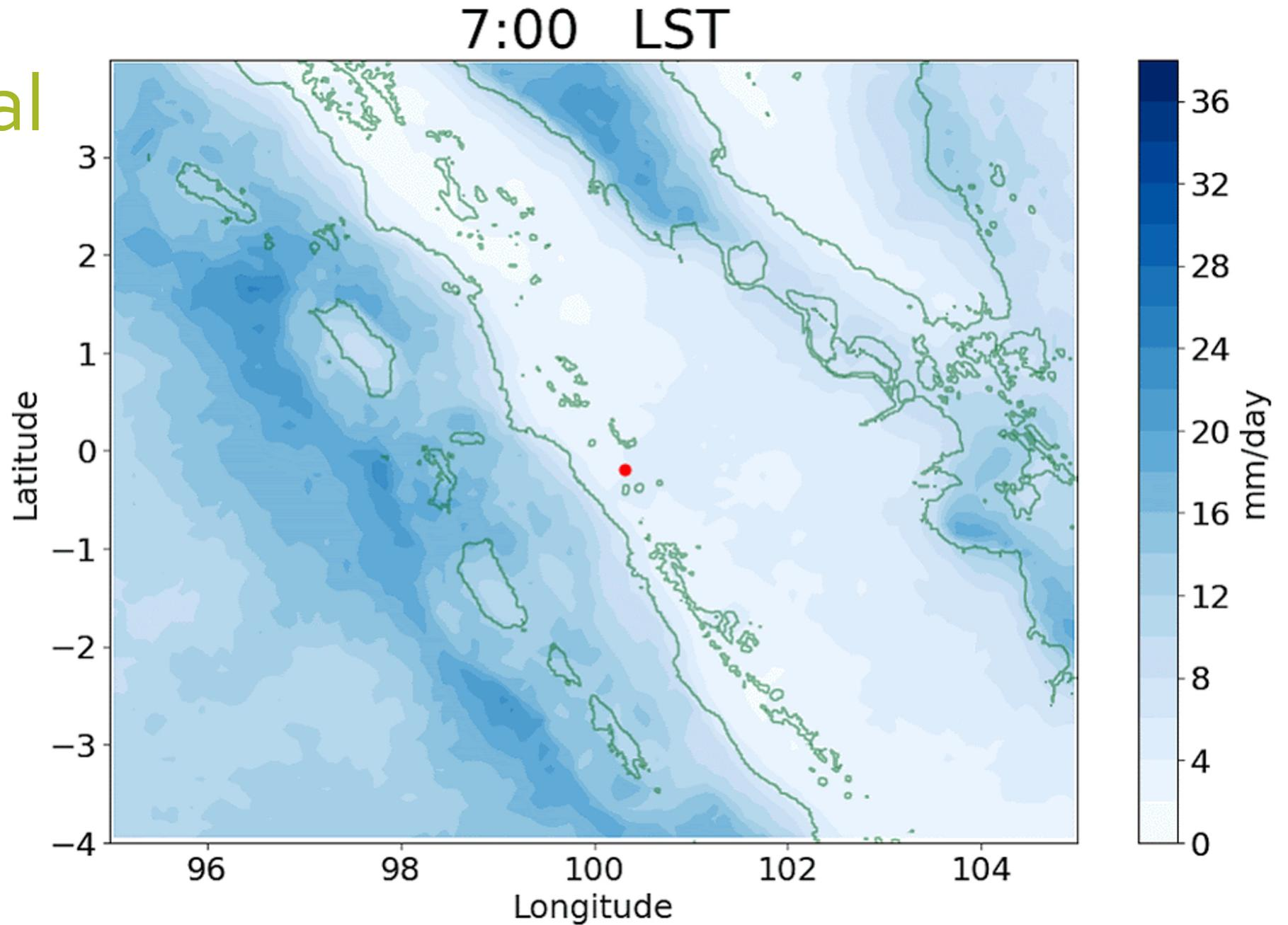
- Breeze circulation not visible (data above 2km, too high)
- Thermal tides visible in averaged horizontal wind diurnal variation
- Vertical wind evolution shows clear diurnal characteristic: most variability observed below 500mb;
  - positive anomalies (relative to the mean profile) before noon
  - negative anomalies between 12 and 18LST correlated with precipitation; both thicken over time

# Mean diurnal evolution

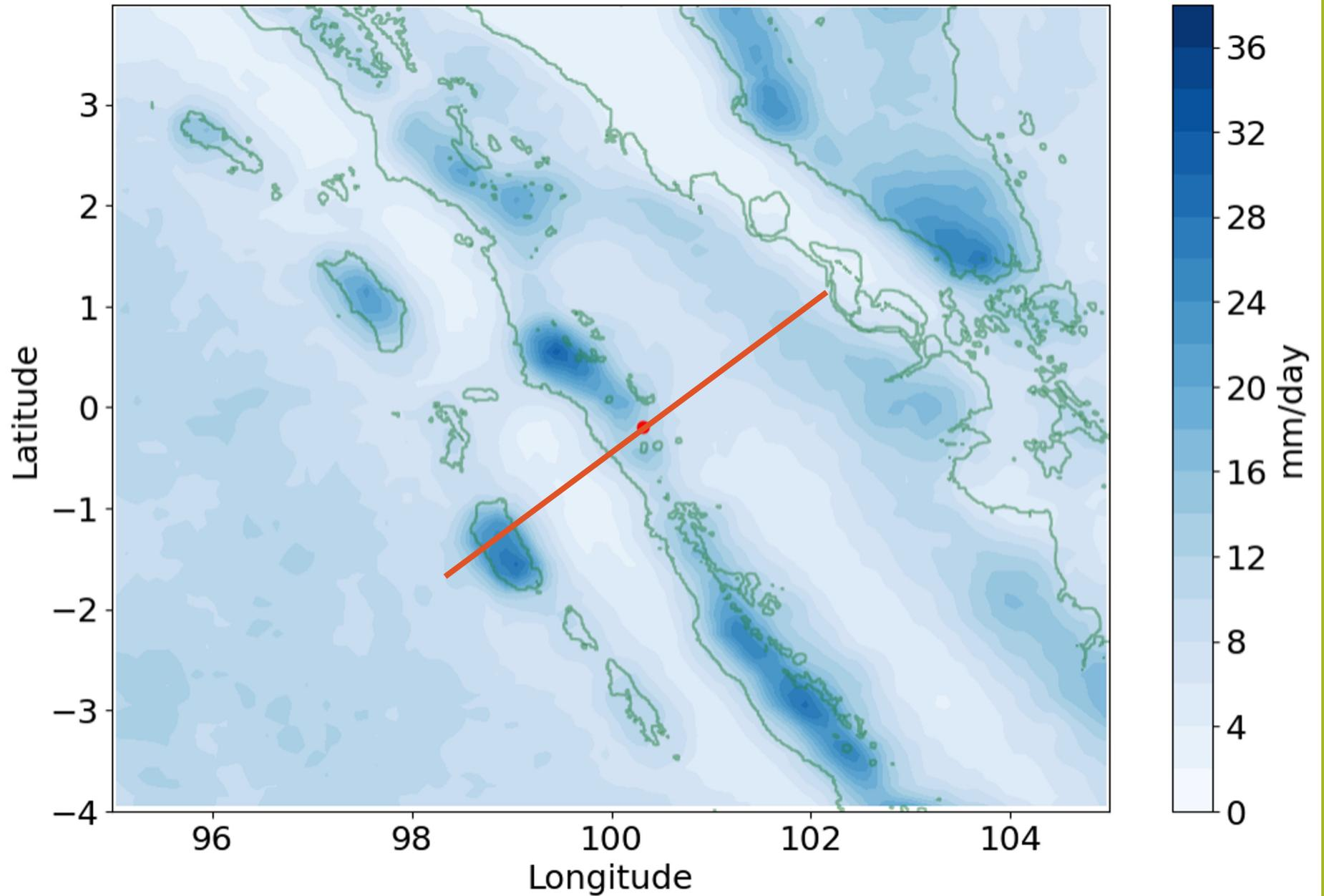


- Breeze circulation not visible (data above 2km, too high)
- Thermal tides visible in averaged horizontal wind diurnal variation
- Vertical wind evolution shows clear diurnal characteristic: most variability observed below 500mb;
  - positive anomalies (relative to the mean profile) before noon
  - negative anomalies between 12 and 18LST correlated with precipitation; both thicken over time

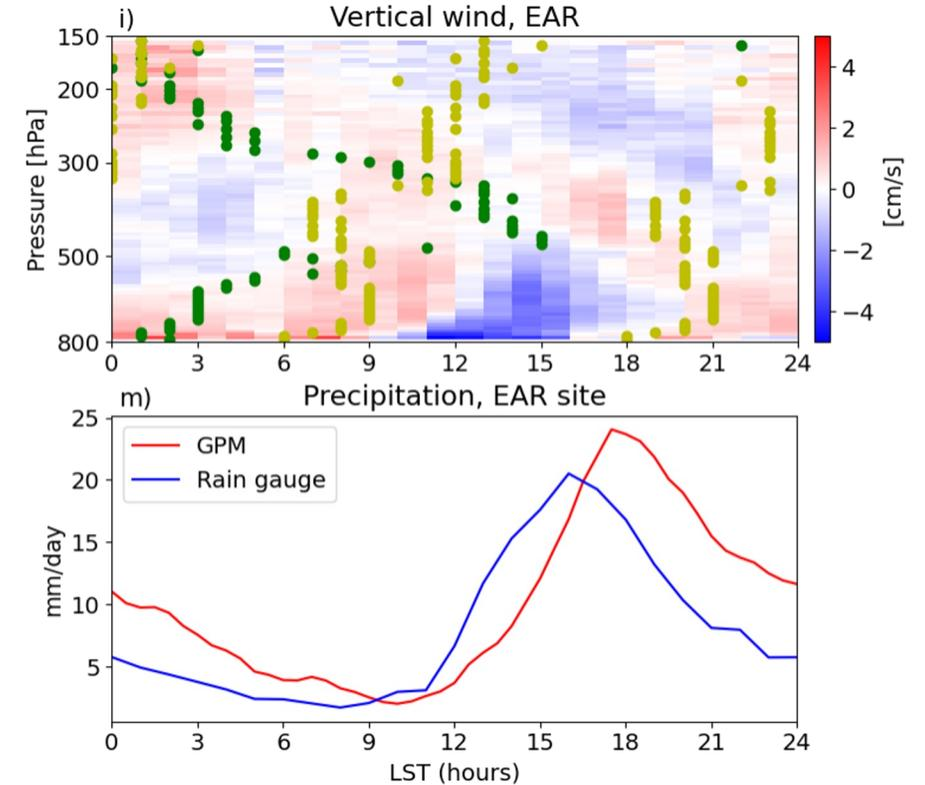

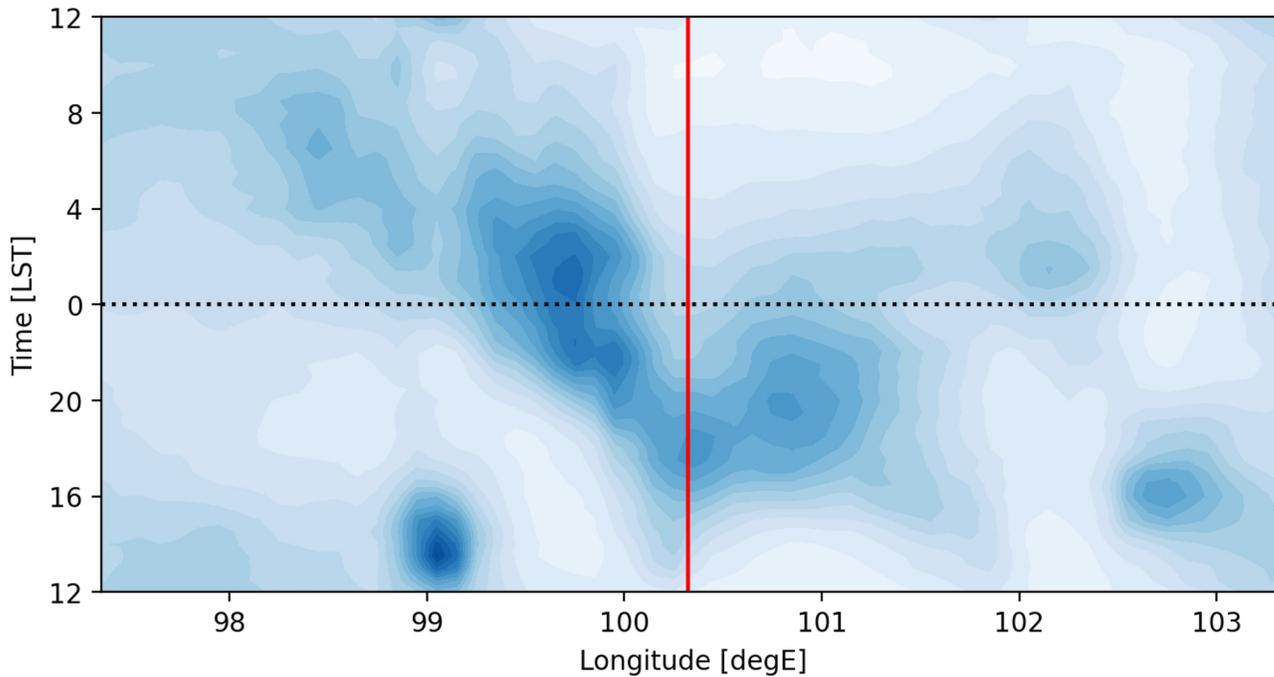
# Mean diurnal evolution



# Mean diurn evolution

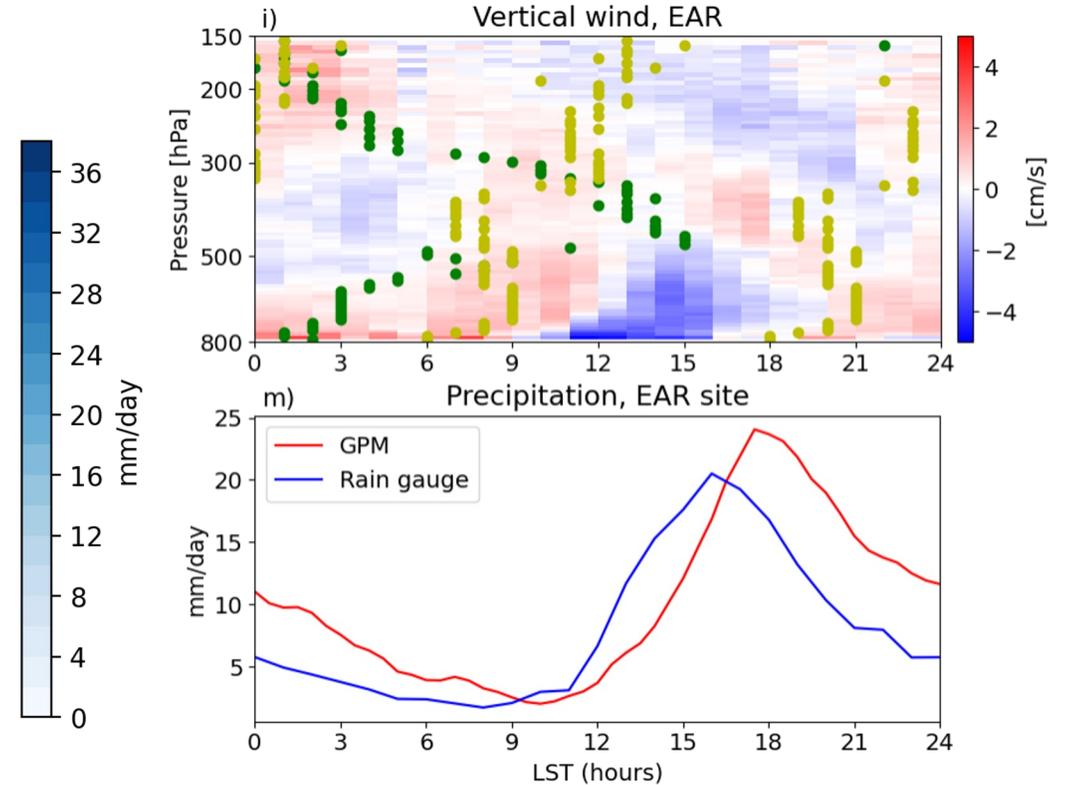
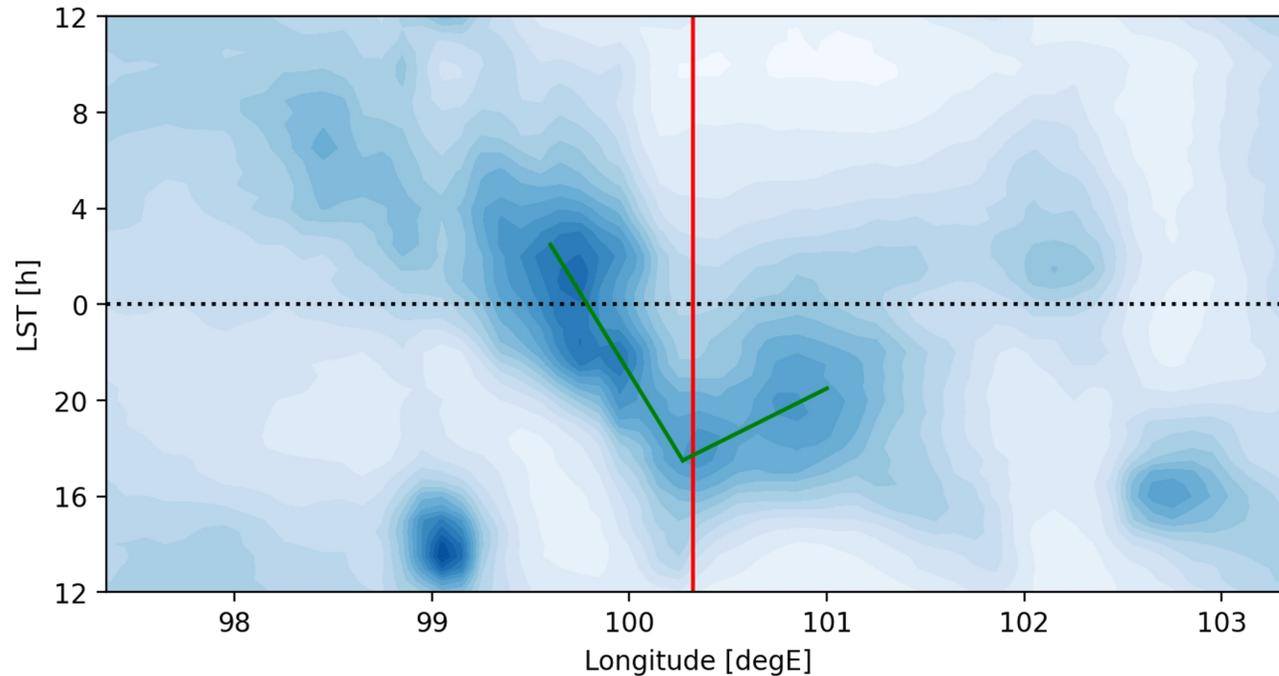


# Mean diurnal evolution


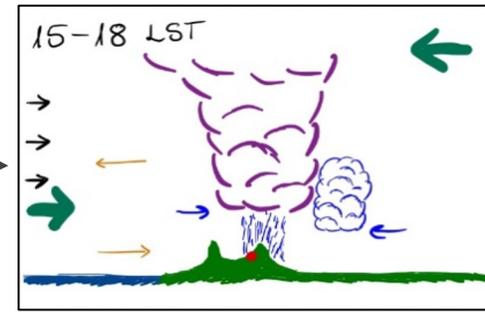
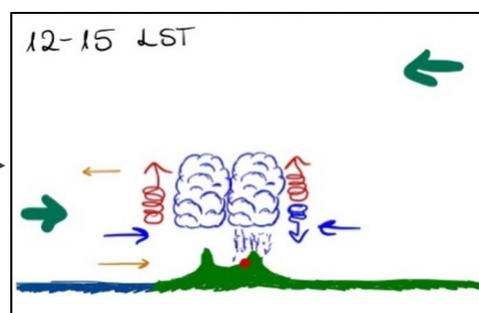
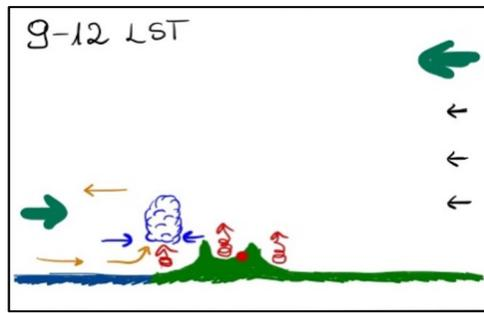


- Precipitation develops over west coast/mountain ranges and propagates inland and offshore; inland propagation is faster

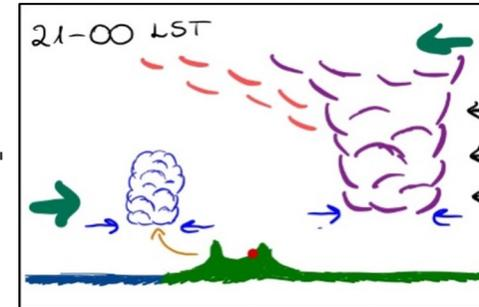
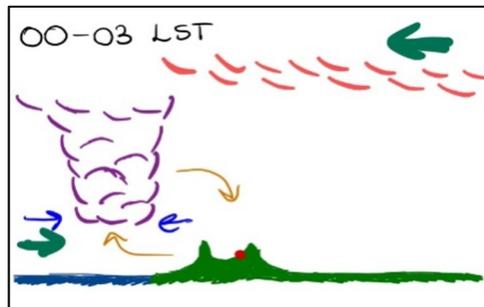
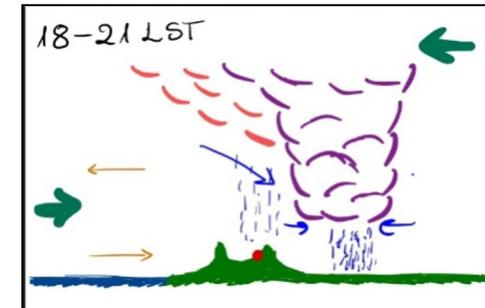
# Mean diurnal evolution



- Precipitation develops over west coast/mountain ranges and propagates inland and offshore; inland propagation is faster
- EAR location affected by in-land, eastward propagation of convective system and its typical structure:
  - convective rain between 12 and 16 LST and associated downward motions
  - then stratiform precipitation



## TYPICAL DIURNAL CYCLE OVER WEST SUMATRA



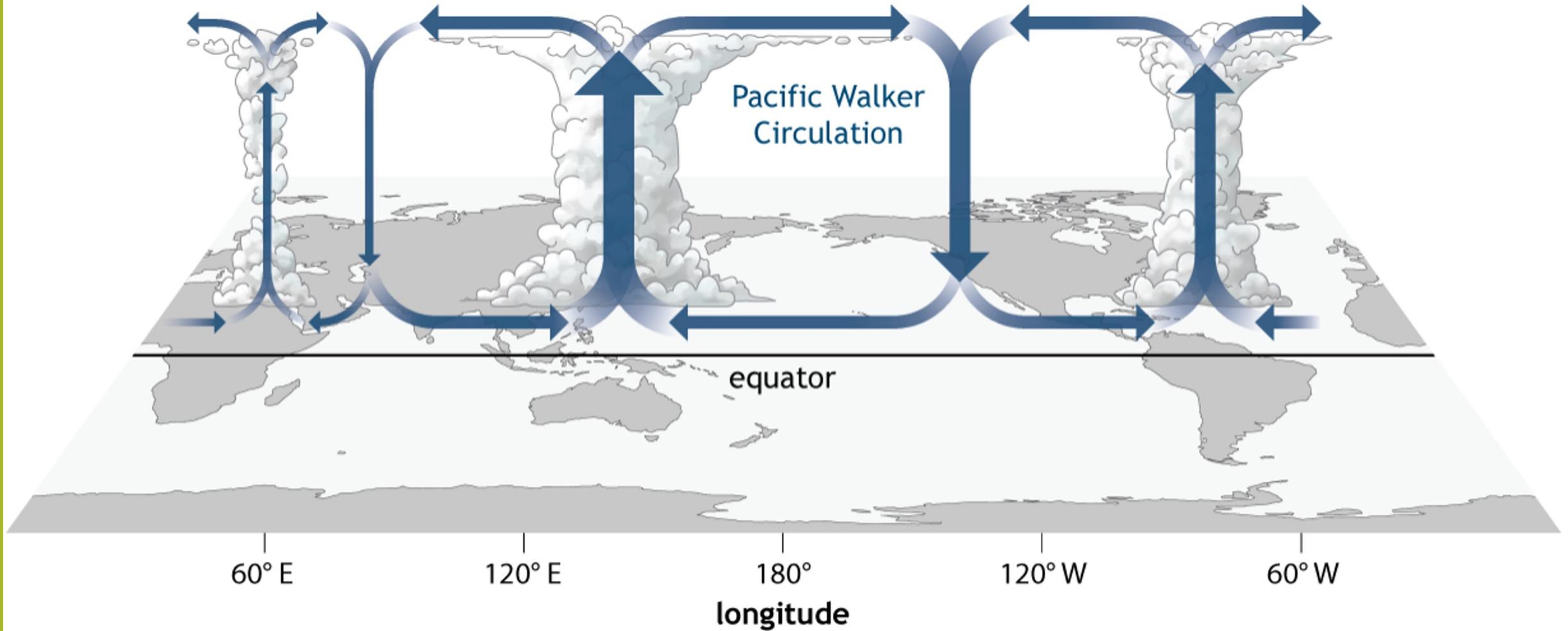
- shallow convective clouds, cumulus congestus
- deep convective clouds, stratiform and anvil clouds
- background flow
- clouds circulation
- tides
- ascent
- descent
- breeze

# Variations due to large-scale phenomena

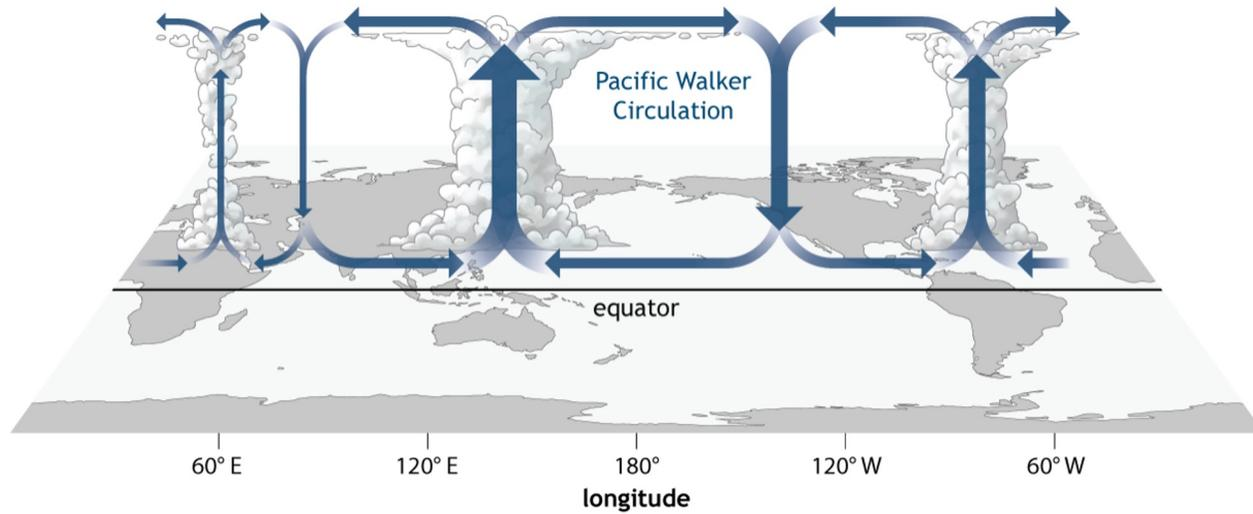
- Anomalies of all wind components averaged over specific days (e.g. El Nino days, La Nina days)
- Comparison between mean standard deviation for those days
- Composites of diurnal evolution of precipitation data:
  - local at EAR site: rain gauge and GPM IMERG
  - regional along the line perpendicular to the mountains



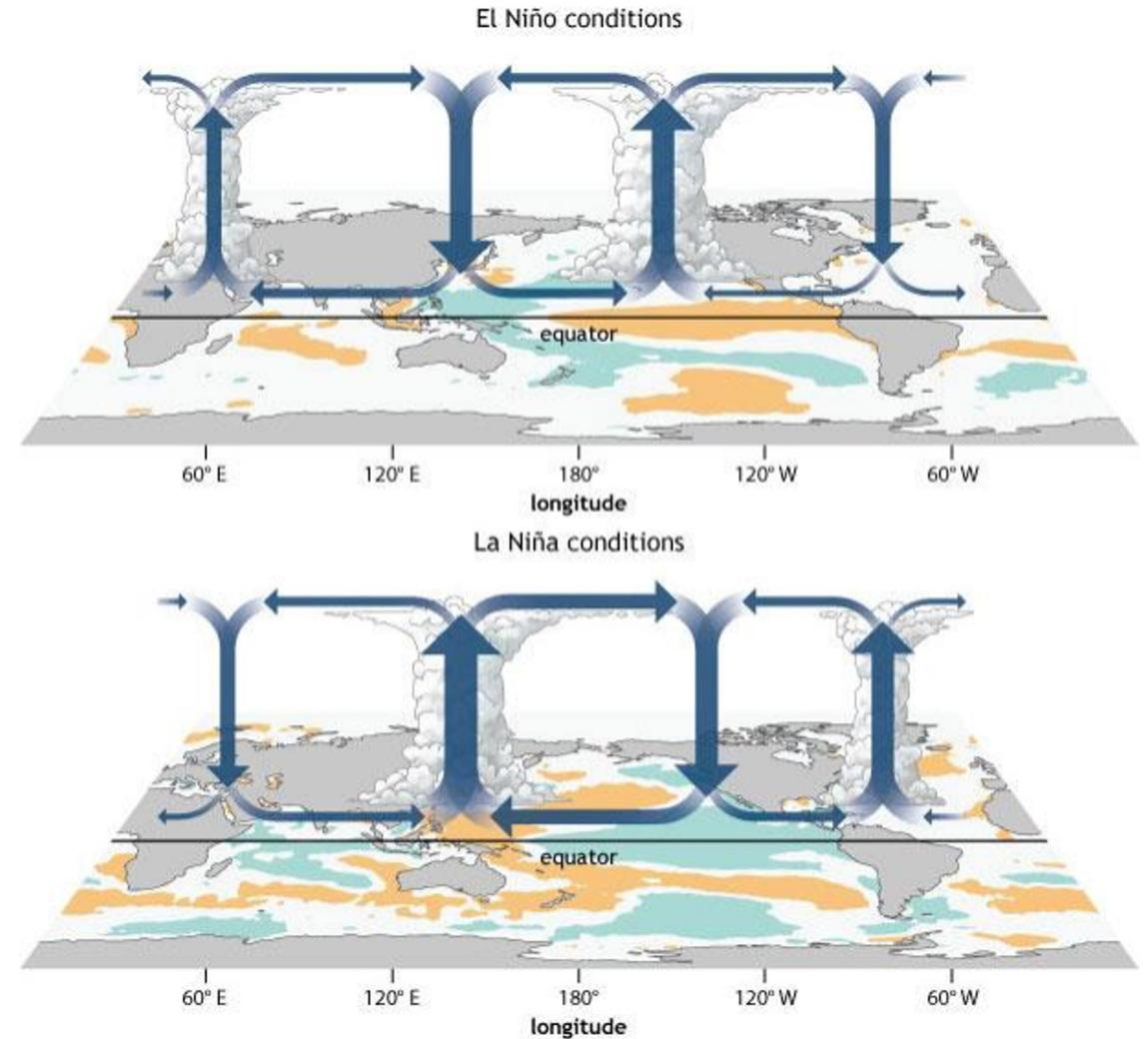
# El Nino Southern Oscillation (ENSO)



# El Niño Southern Oscillation



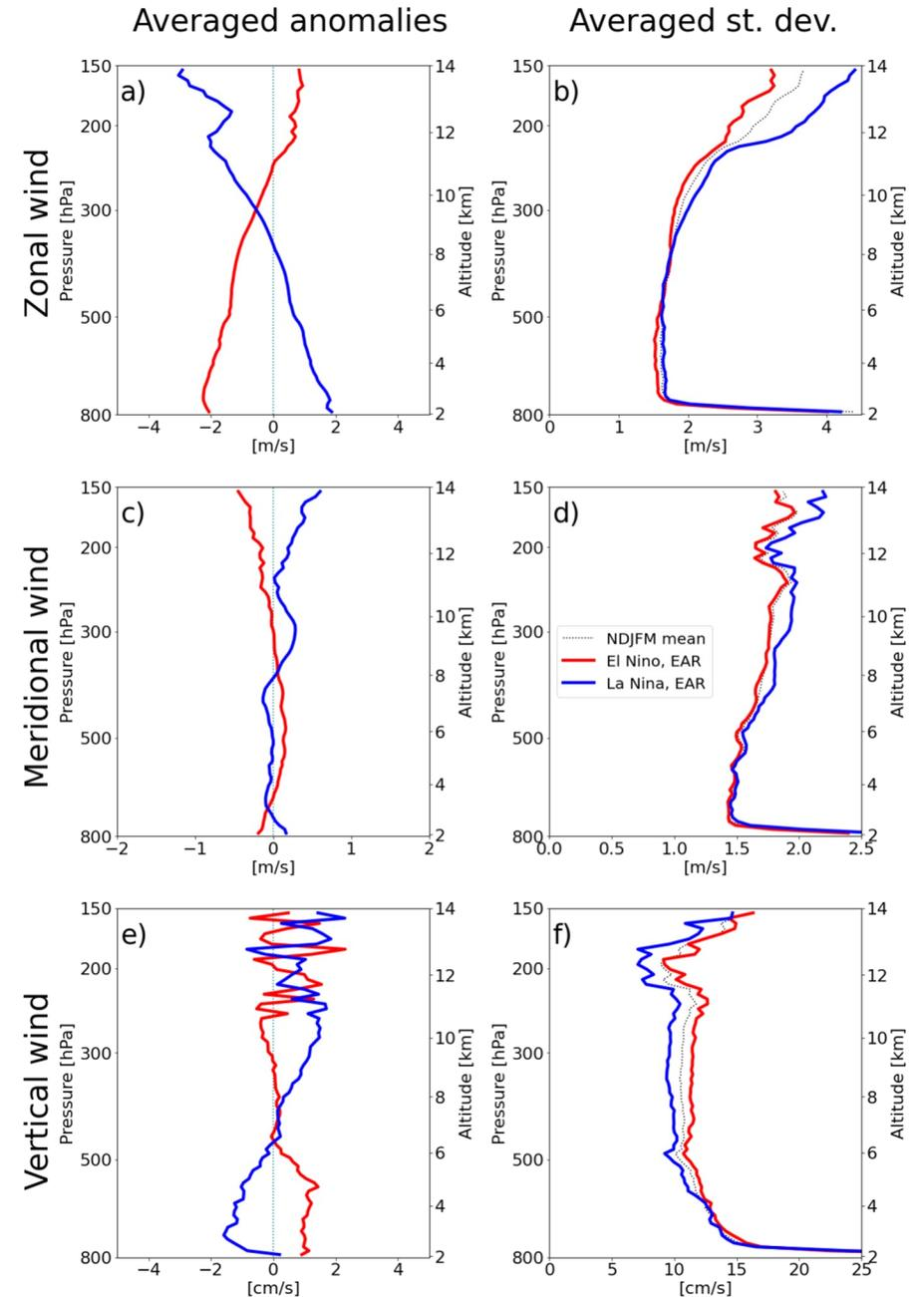
NOAA Climate.gov



# El Nino Southern Oscillation (ENSO)

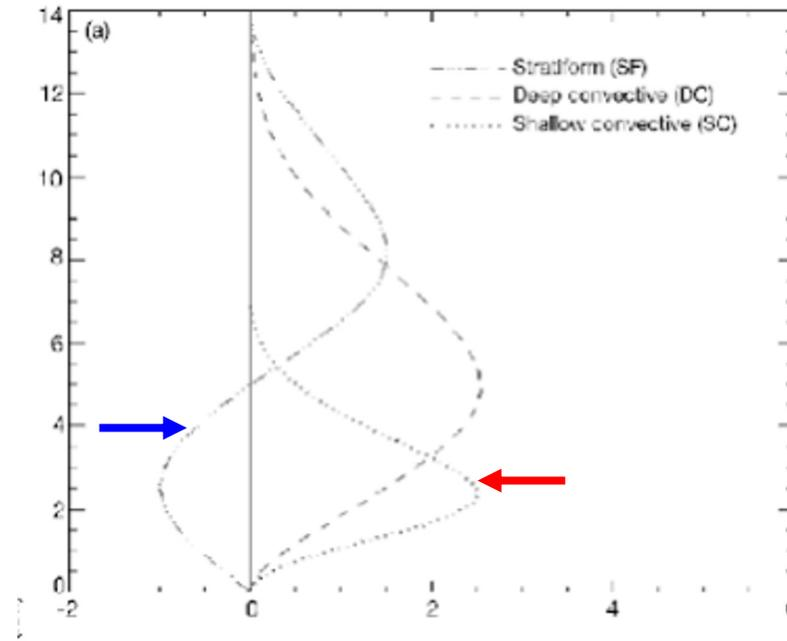
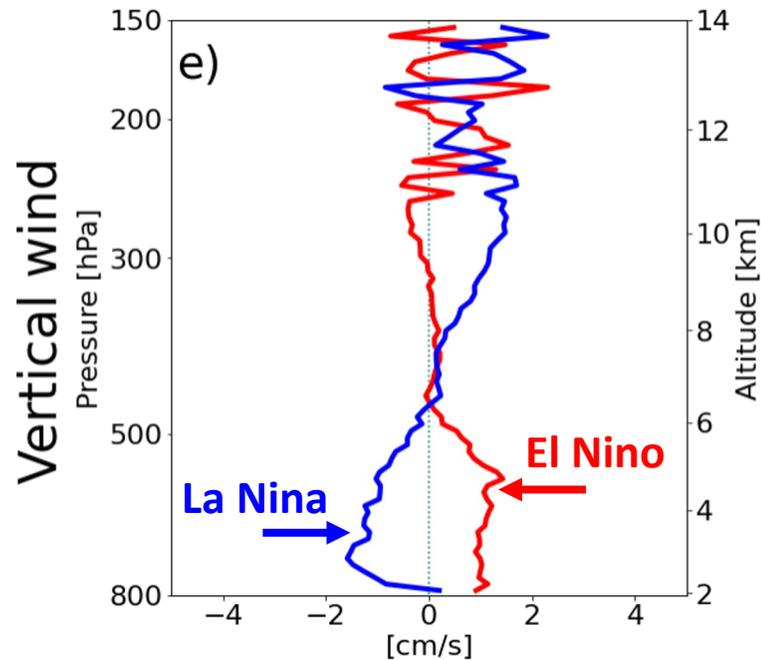


- Variations of zonal wind anomalies consistent with the large-scale circulation during El Nino/La Nina
- El Nino:
  - smaller than usual diurnal variations of zonal wind in the upper troposphere
  - positive anomalies of vertical wind in the lower troposphere
- La Nina:
  - larger than usual diurnal variations of zonal wind in the upper troposphere
  - negative anomalies of vertical wind in the lower troposphere and positive anomalies in the higher troposphere



# El Nino Southern Oscillation (ENSO)

(Schumacher et al. 2003)

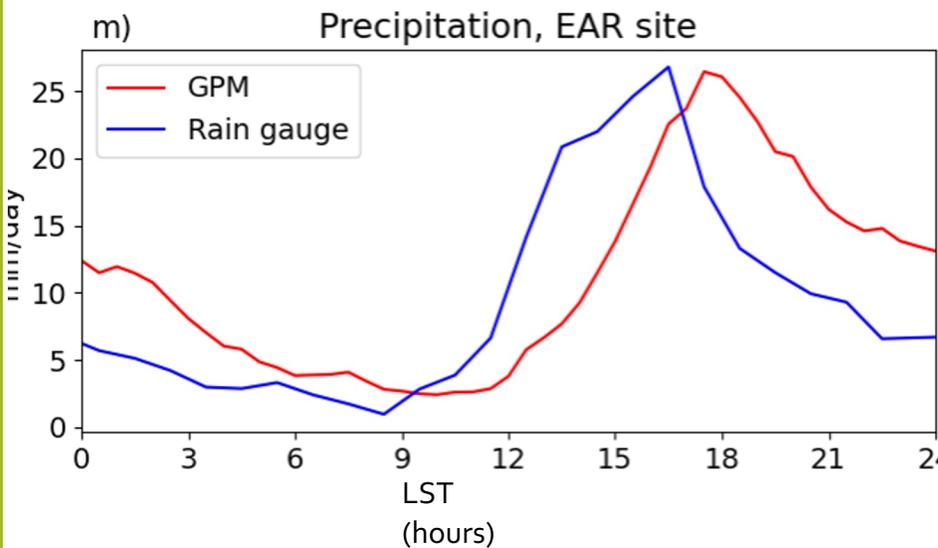
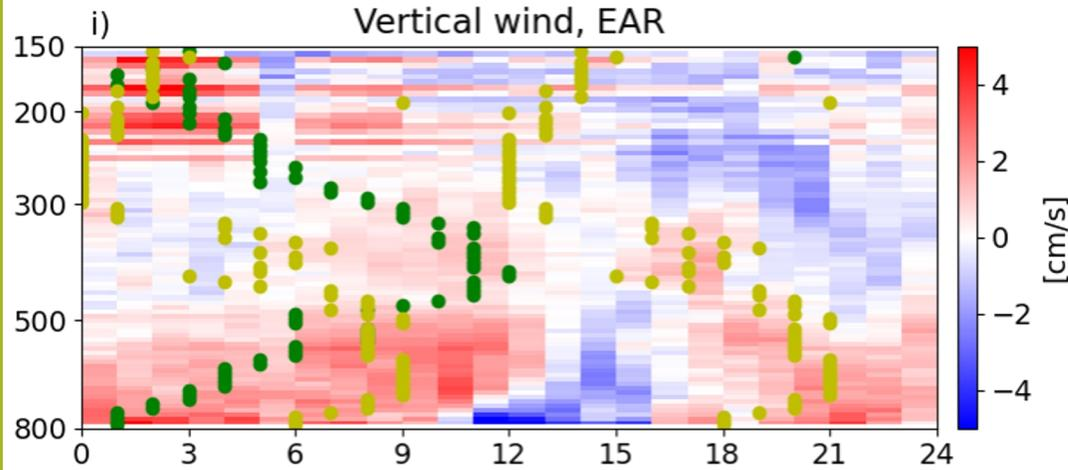


Hypothesis:

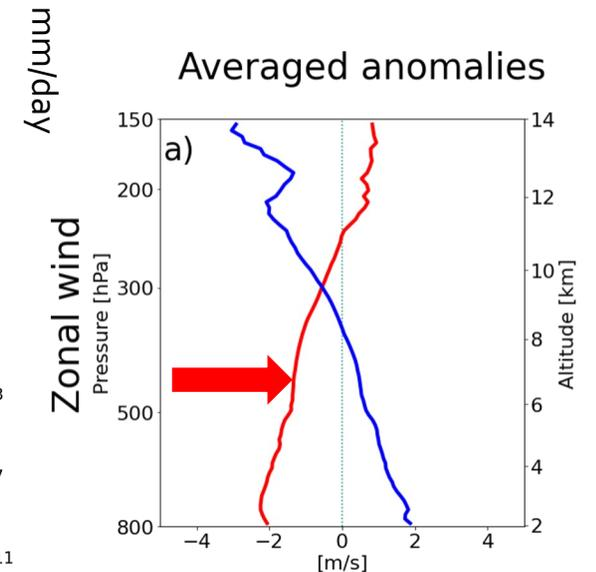
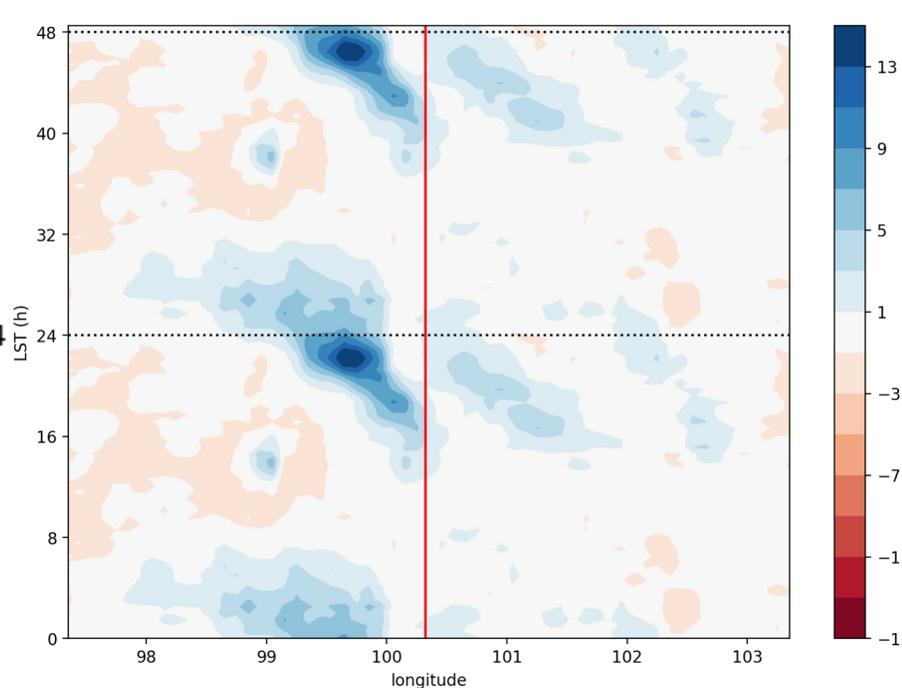
- **El Nino**: increased amount of shallow convective clouds
- **La Nina**: more stratiform clouds

# El Nino

- less downdrafts
- weaker easterlies in the lower troposphere
- suppressed eastward and enhanced westward propagation of precipitation
- positive anomalies of vertical wind in the lower troposphere – shallow convective clouds

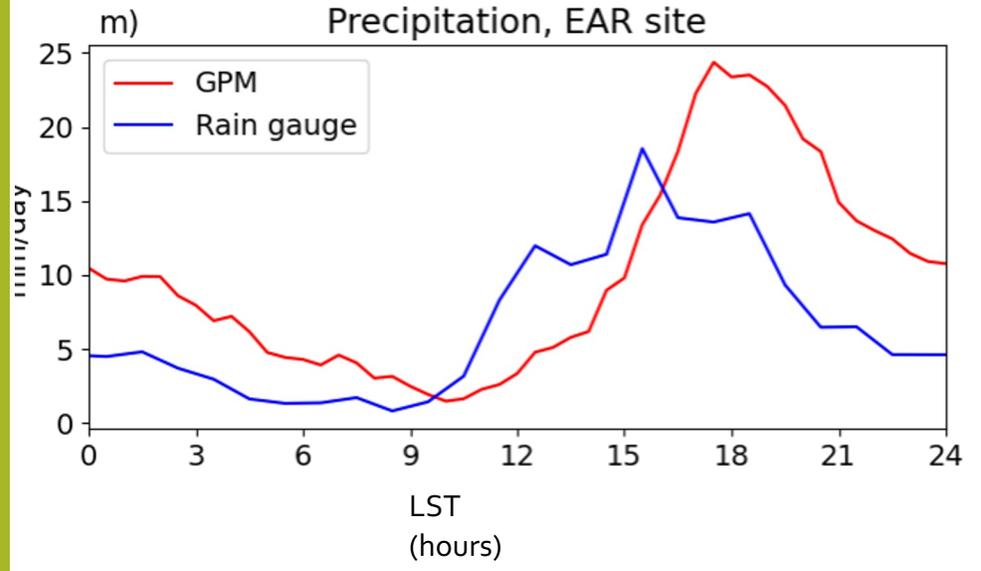
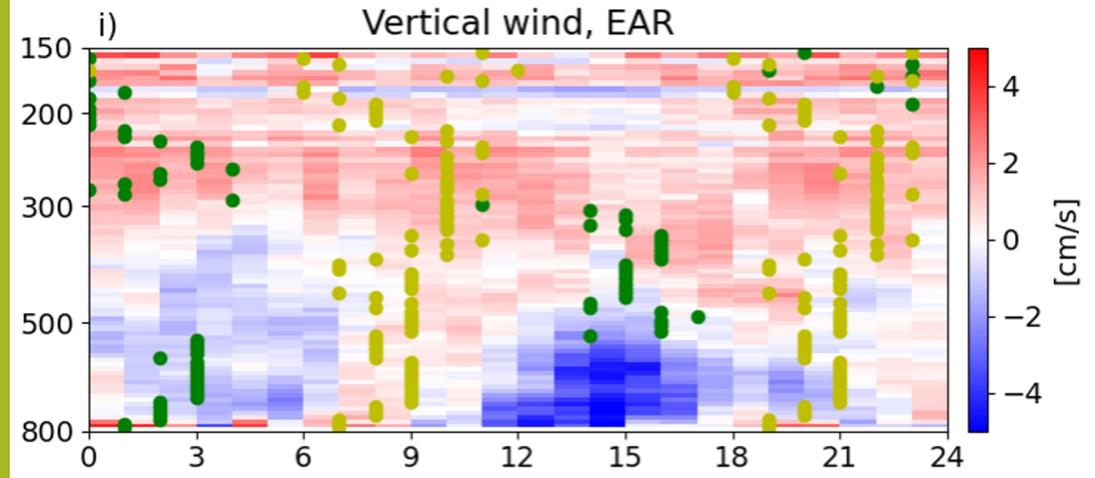


- higher precipitation rates; no change of phase

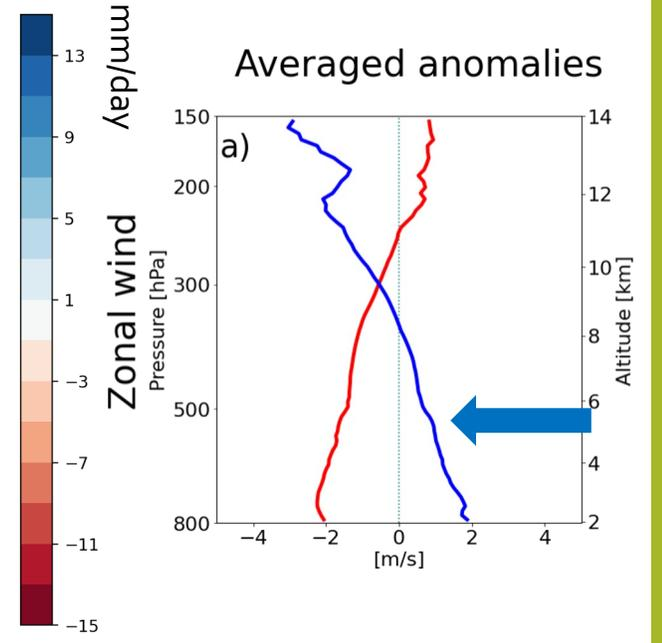
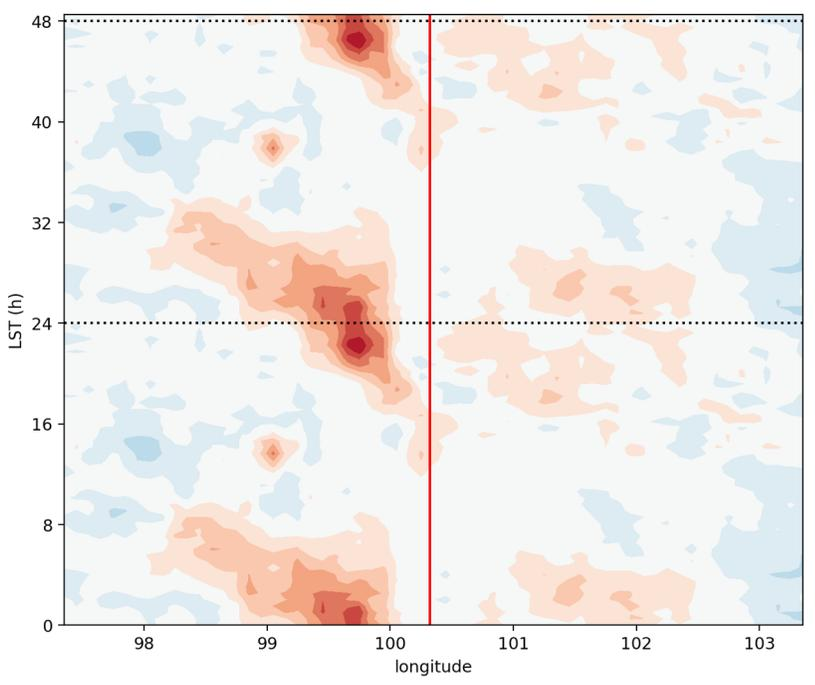


# La Nina

- more downdrafts
- stronger easterlies in the lower troposphere
- enhanced eastward and suppressed westward propagation of precipitation
- positive anomalies of vertical wind in the upper troposphere – stratiform clouds

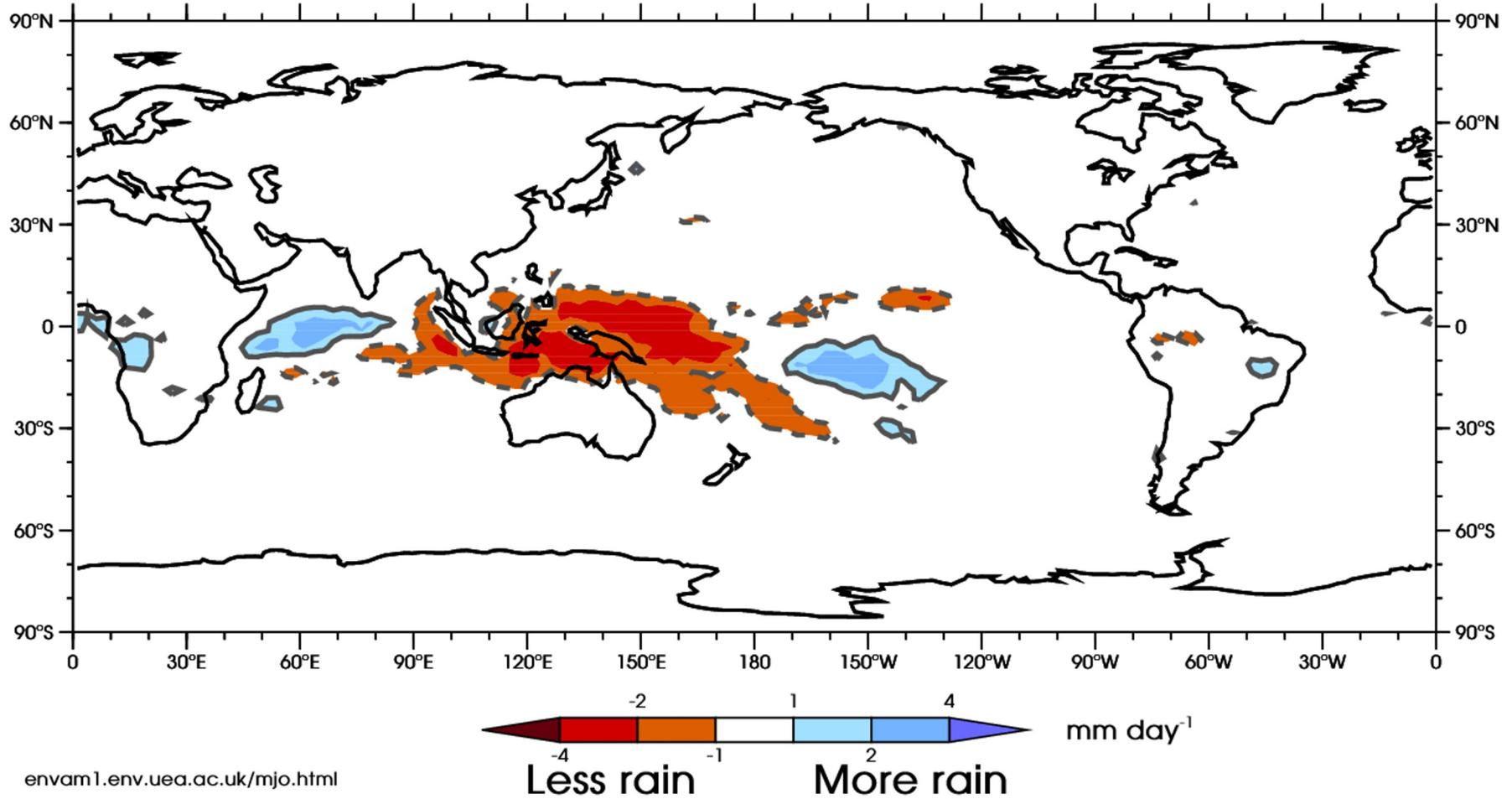
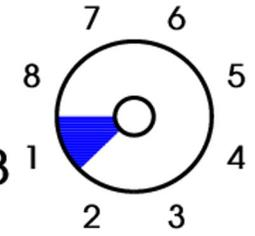


- lower precipitation rates; no change of phase

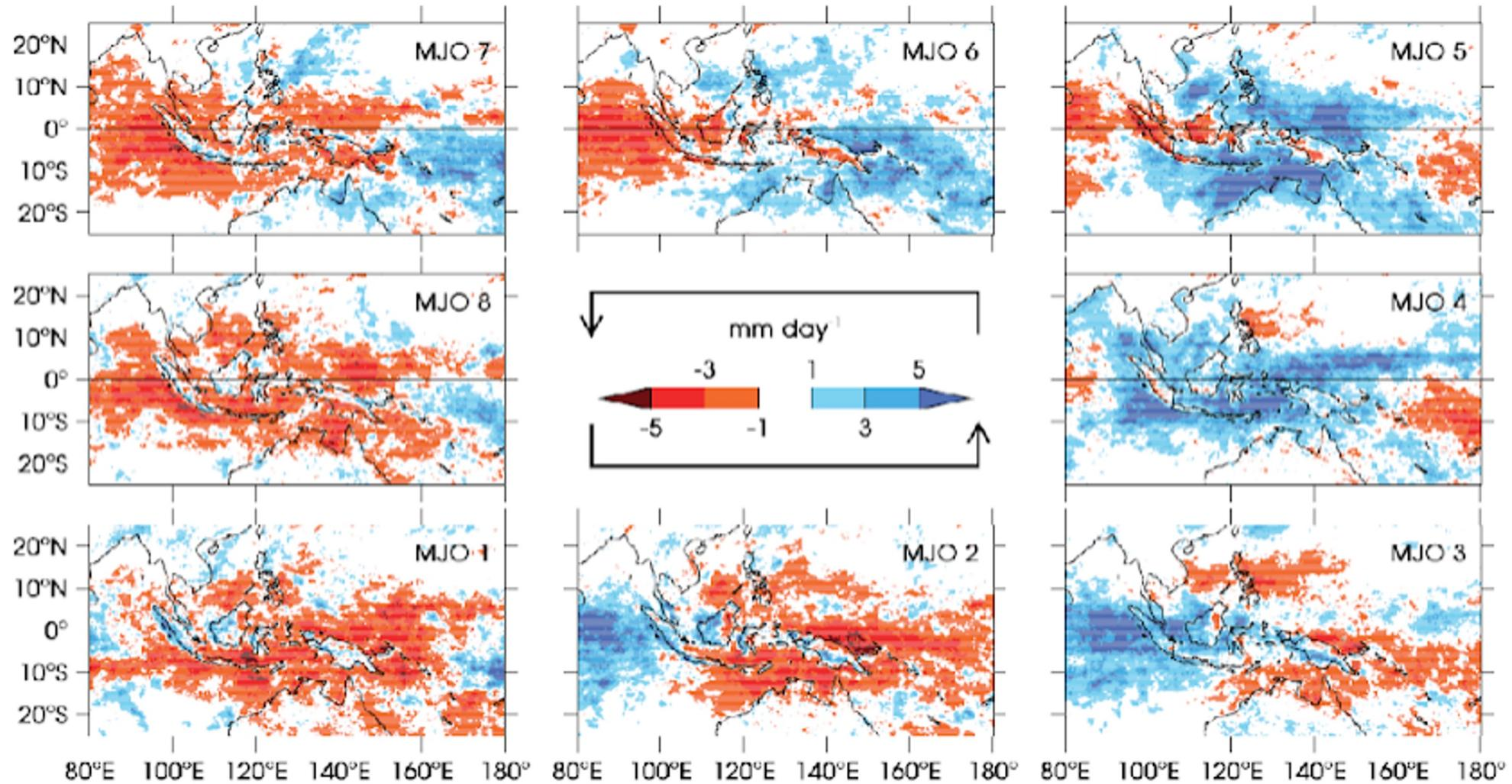


# Madden-Julian Oscillations (MJO)

RMM Phase 1 of 8  
Day 0 of 48



# Madden-Julian Oscillations (MJO)

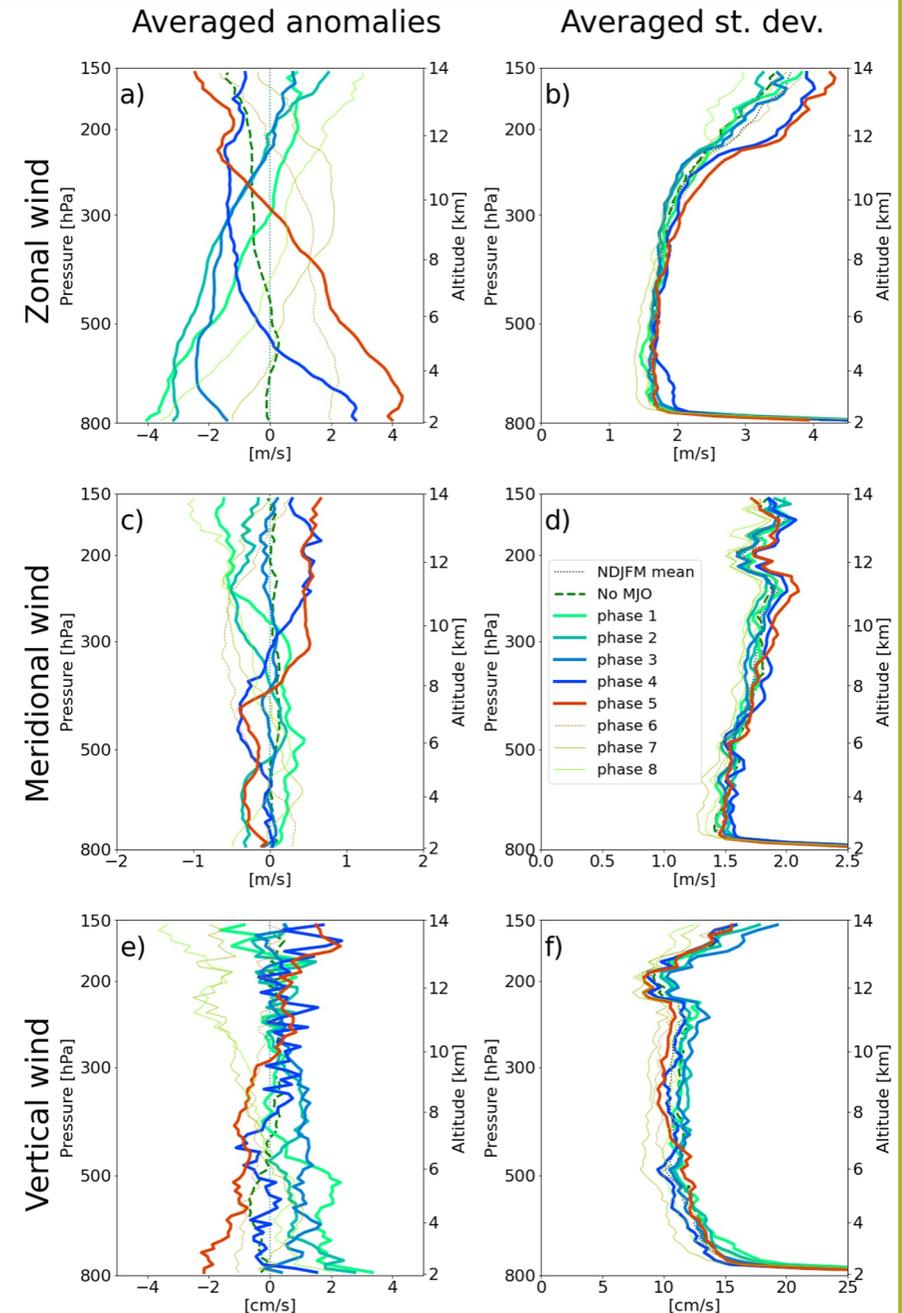




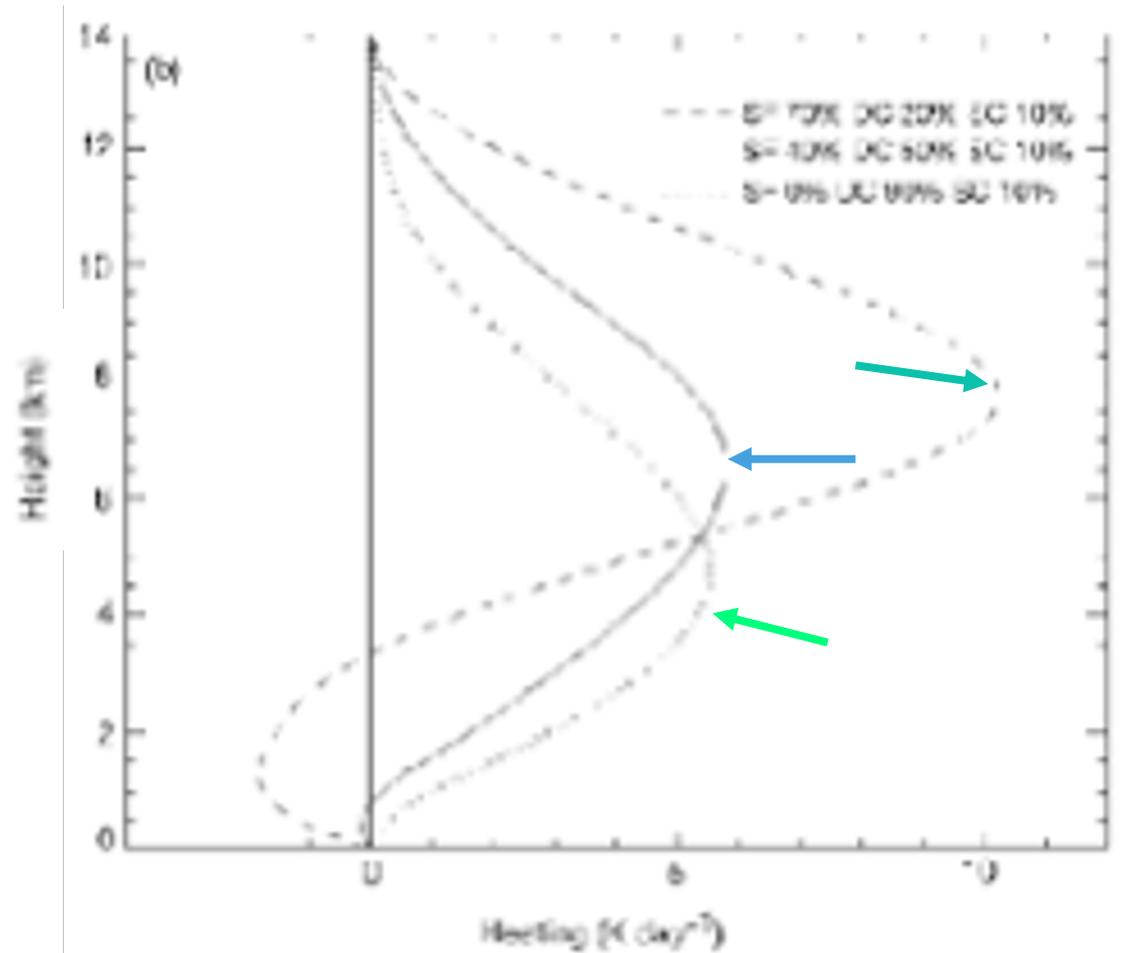
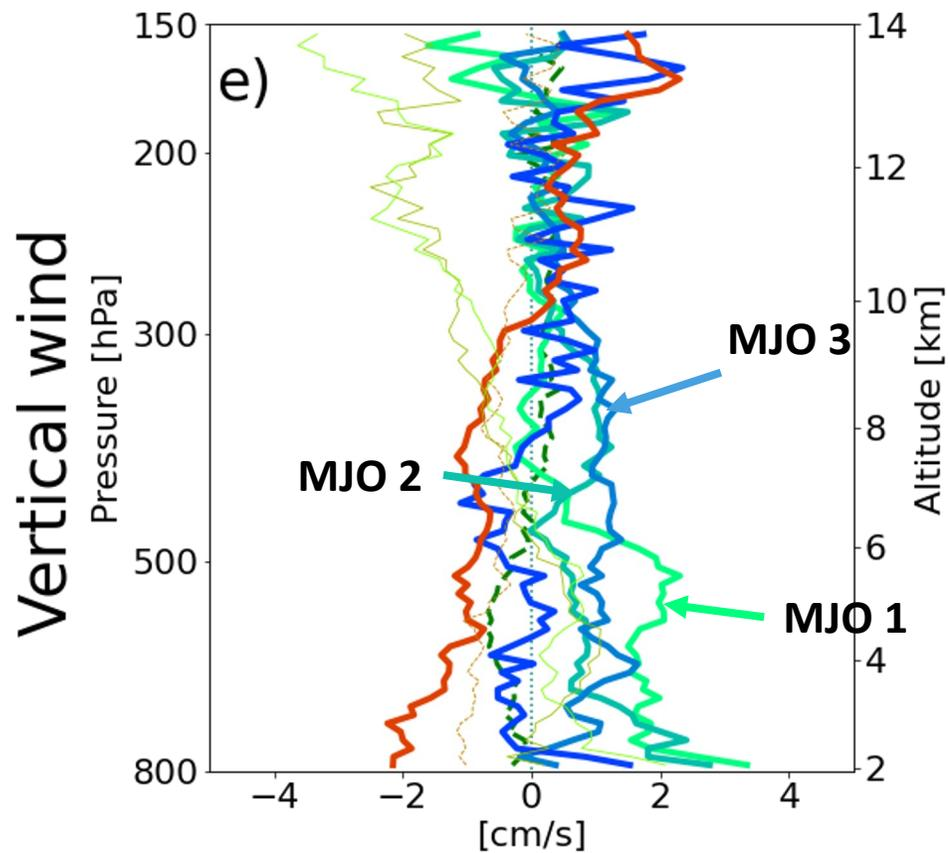
# Madden-Julian Oscillations (MJO)



- Zonal wind variations agree with the structure of propagating convection
- Significant variations in the mean profiles of vertical wind:
  - upward anomalies in the lower and middle troposphere during wet phases of MJO
  - downward anomalies during dry phases of MJO



# Madden-Julian Oscillations (MJO)

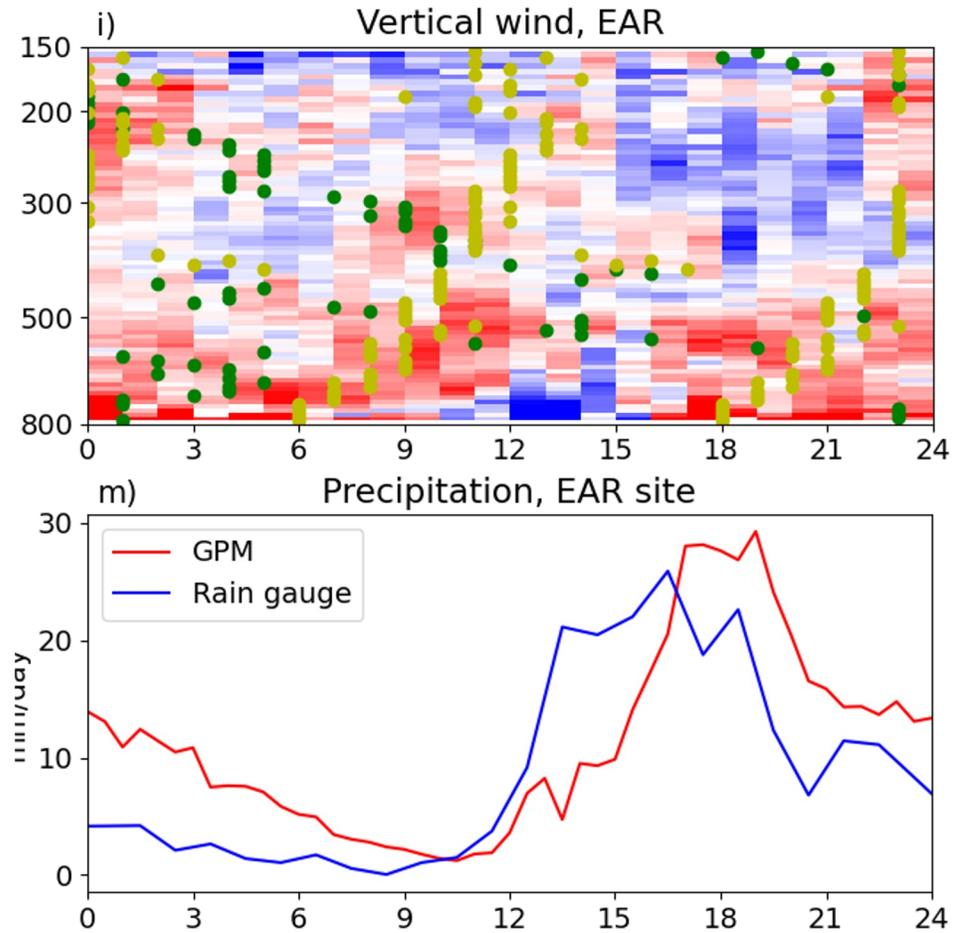


Hypothesis:

- **MJO 1:** increased amount of convective clouds (shallow and deep)
- **MJO 2:** more stratiform and shallow convective clouds
- **MJO 3:** increased amount of stratiform and deep convective clouds

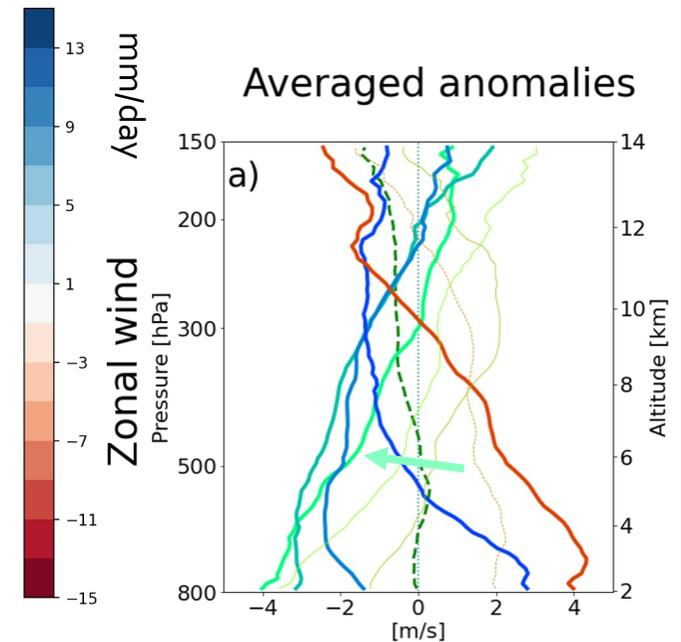
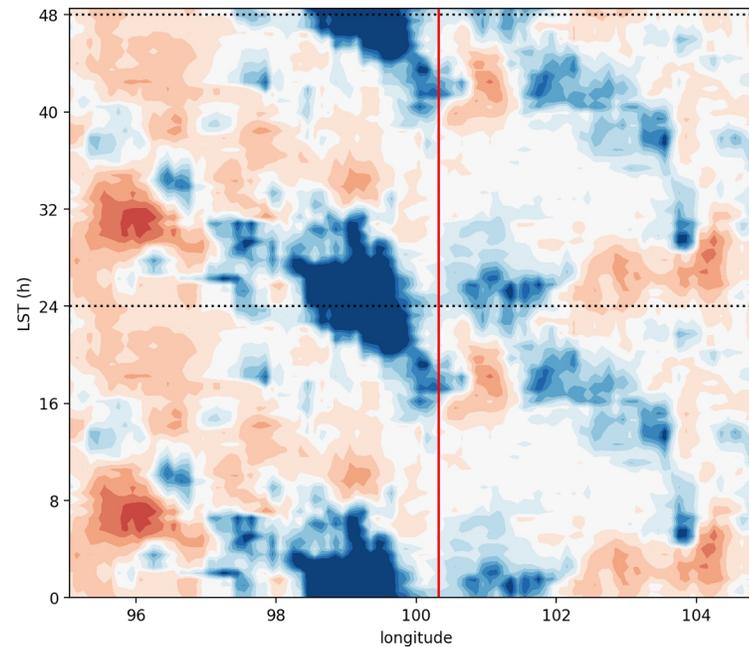
(Schumacher et al. 2003)

# MJO phase 1



Hypothesis:

- **MJO 1:** increased amount of convective clouds (shallow and deep)
- less downdrafts
- weaker easterlies in the lower troposphere
- suppressed eastward and enhanced westward propagation of precipitation
- positive anomalies of vertical wind in the lower troposphere – shallow convective clouds

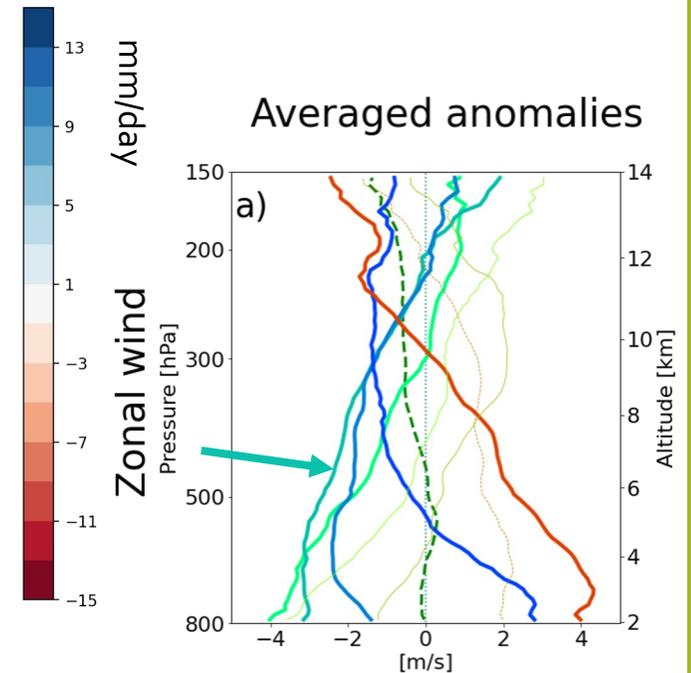
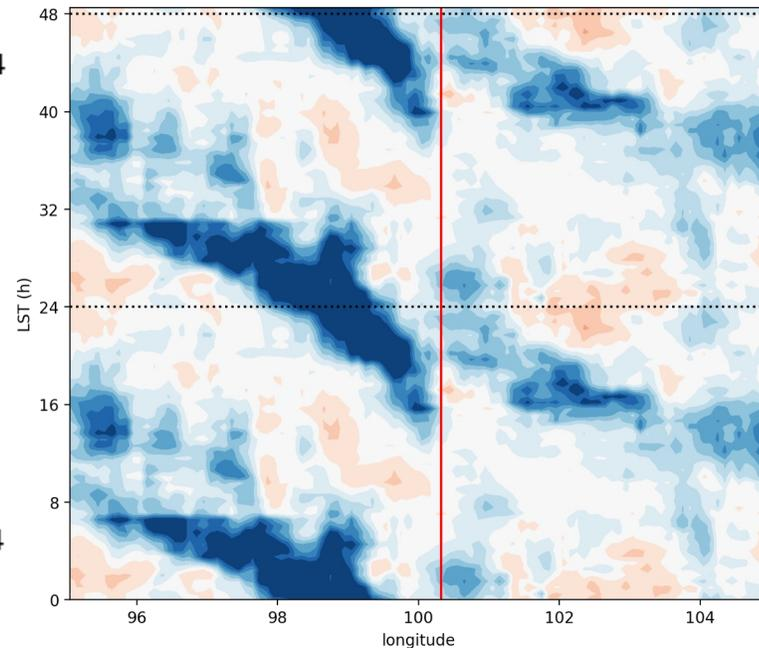
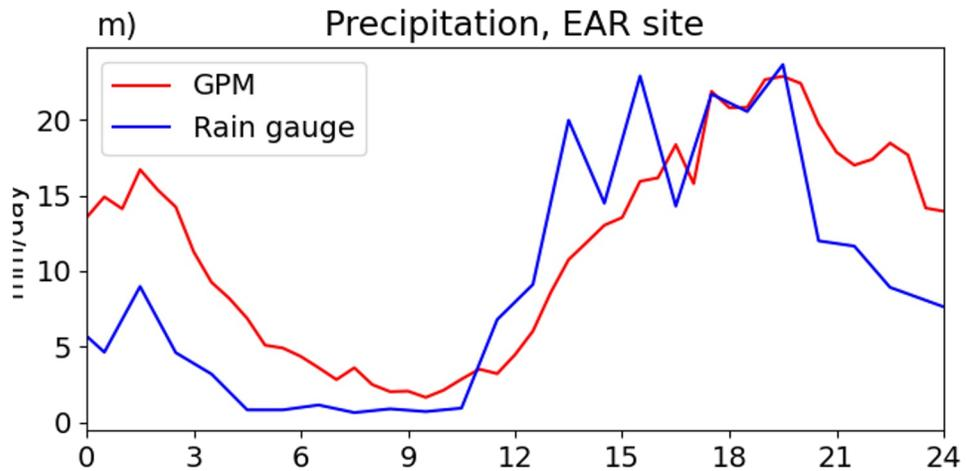
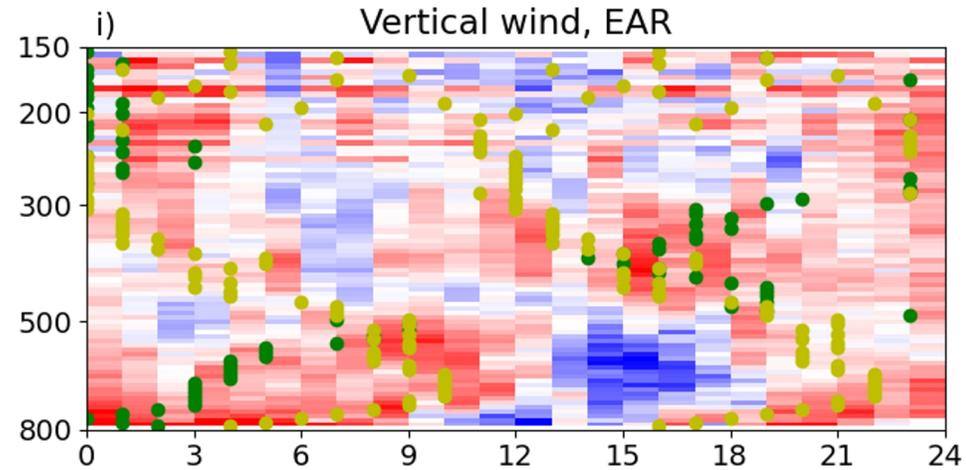


# MJO phase 2

Hypothesis:

- **MJO 2:** more stratiform and shallow convective clouds

- weaker easterlies in the lower troposphere
- suppressed eastward and enhanced westward propagation of precipitation
- positive anomalies of vertical wind in the lower troposphere – shallow convective clouds;  
positive anomalies in the middle troposphere during afternoon and evening – stratiform clouds

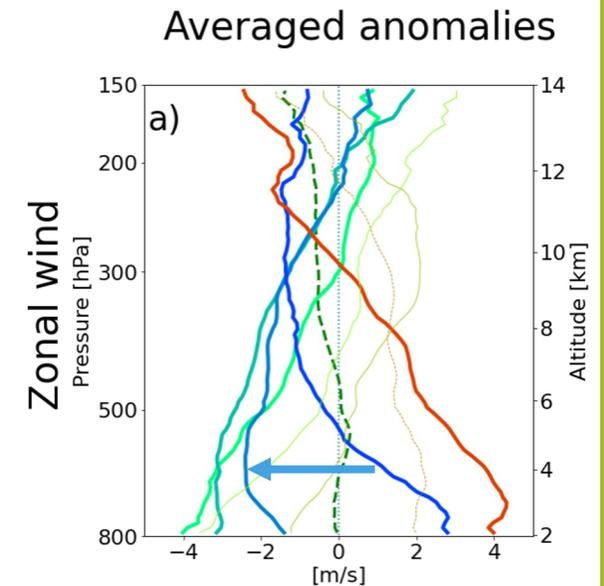
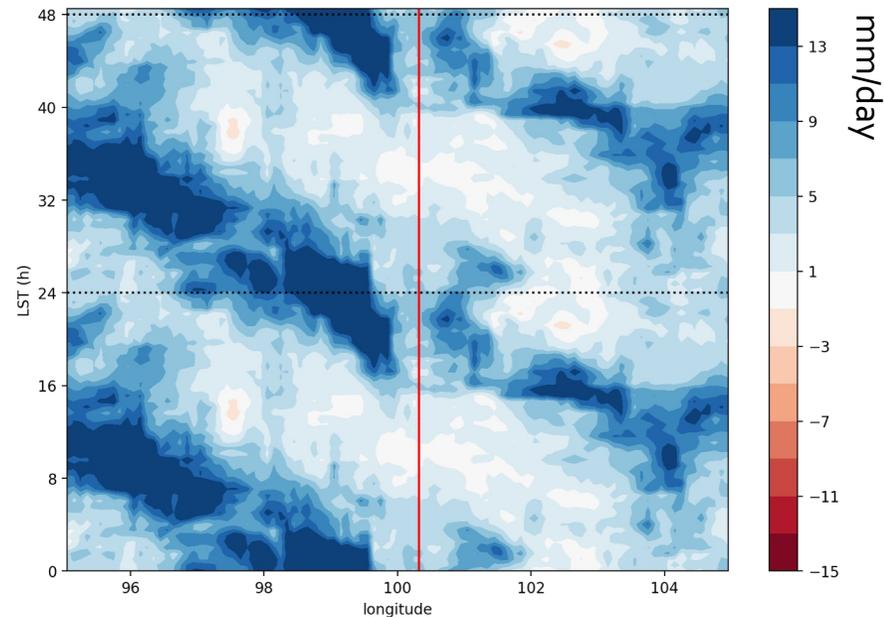
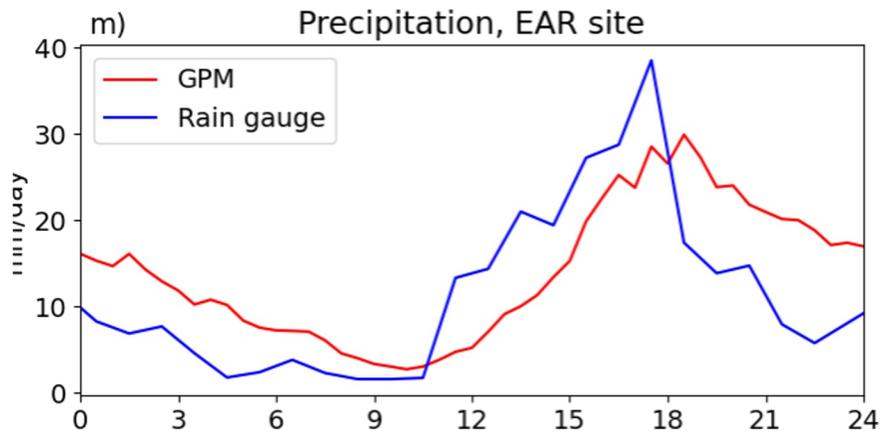
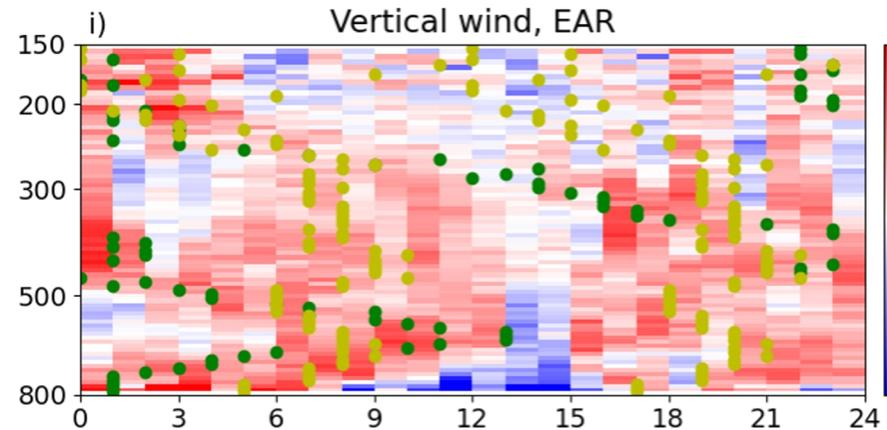


# MJO phase 3

Hypothesis:

- **MJO 3**: increased amount of stratiform and deep convective clouds

- weaker easterlies in the lower troposphere
- suppressed eastward and enhanced westward propagation of precipitation
- significant positive anomalies of vertical wind in the middle troposphere throughout the day – deep convective and stratiform clouds



# Summary

EAR observations of horizontal winds agree with ERA-5 reanalysis, but vertical wind observation differ with ERA-5 representation

Mean diurnal evolution of horizontal winds has characteristics of thermal tides

Diurnal variability of vertical wind is associated with evolution of clouds and precipitation

Variations of zonal wind in the lower troposphere correlate with the propagation of precipitation around Sumatra mountains

- stronger westerlies – enhanced inland and suppressed offshore propagation

- weaker westerlies – suppressed inland and enhanced offshore propagation

# THANK YOU



---

Don't hesitate to ask questions

